

#### **Enquiries**

Rowan Shee pdc@jabalbina.com.au

Ph: 07 4098 5500

#### Copyright

© 2012 Jabalbina Yalanji Aboriginal Corporation. Copyright and ownership of Jalunji-Warra and Eastern Kuku Yalanji people's cultural knowledge, and ethno-biological and ethno-ecological knowledge, that appears in this document, remains the property of the traditional owners and custodians of that knowledge. To the extent permitted by law, all rights are reserved and no part of this publication covered by copyright may be reproduced or copied in any form or by any means except with the written permission of the Jabalbina Yalanji Aboriginal Corporation.

#### **Report Citation**

Jalunji-Warra People, Shee, R. 2012. Bama Ngulkurrku Wawu Wawurrku Bundangka Bubungu Jalunbu: Healthy Mob, Healthy Land and Sea. Eastern Kuku Yalanji Indigenous Protected Area Management Plan Stage 2. Mossman: Jabalbina Yalanji Aboriginal Corporation.

Design by: Jacqui Smith - www.cix.com.au

#### **Important Disclaimer**


Jabalbina advises that the information contained in this publication comprises general statements based on workshops and related research. The reader needs to be aware that such information may be incomplete or unable to be used in any specific situation. To the extent permitted by law, Jabalbina (including its employees and consultants) excludes all liability to any person for any consequences, including but not limited to all losses, damages, costs, expenses and any other compensation, arising directly or indirectly from using this publication (in part or in whole) and any information or material contained in it.

Aboriginal and Torres Strait Islander readers are warned that this document may contain images of deceased people.











# Table of Contents

1	Our	vision for Jaiunji-vvarra Bubu and Jaun	1
2	The	story of our Indigenous Protected Area (IPA)	2
	2.1	The Eastern Yalanji Native Title Determination and ILUAs	2
	2.2	Parks on our <i>Jalun</i>	4
	2.3	The Eastern Yalanji IPA Consultation Project	4
	2.4	The Jalunji-Warra Stage of the Eastern Yalanji IPA	5
3	Our	area for Stage 2 of IPA planning— Jalunji-Warra Bubu and Jalun	6
4	Inte	rnational categories for our IPA	8
5	Deci	sion-making for our IPA	10
	5.1	Jalunji-Warra decision-making structure	10
	5.2	Sharing our Country with other decision-makers	10
	5.3	International category for our governance	10
6	Our	values of Jalunji-Warra <i>Bubu</i> and <i>Jalun</i>	12
	6.1	Our lore	
	6.2	Our Traditional management	13
	6.3	Our cultural activities	13
	6.4	Our language	13
	6.5	Our sacred sites	14
	6.6	Our bubu	15
	6.7	Our waterway	16
	6.8	Our coastline	16
	6.9	Our jalun and reef	17
	6.10	Our islands	17
7	Thre	eats to our Values	18
	7.1	Not being on Country	18
	7.2	Lack of funding for rangers and other caring for Country work	19
	7.3	Lack of power	19
	7.4	Jalunji-Warra culture losing strength	20

	7.5	Wrong development	21
	7.6	Feral animals and weeds	21
	7.7	Disrespectful visitors	21
	7.8	Wrong fishing and sea hunting	23
	7.9	Wrong fire	23
	7.10	Climate change	24
8	Our s	strategies for reaching our vision for Jalunji-Warra Bubu and Jalun	25
	8.1	Return to Live on Bubu Strategy	27
	8.2	Economic Development Strategy	28
	8.3	Ranger Training and Funding Strategy	28
	8.4	Partner Engagement Strategy	30
	8.5	Visitor Management and Public Education Strategy	32
	8.6	Cultural Management Strategy	34
	8.7	Pest and Weed Strategy	36
	8.8	Fishing and Sea Hunting Strategy	37
	8.9	Fire Strategy	39
		Threatened Species Strategy	
	8.11	Healthy Reef and Islands Strategy	41
	8.12	Coastal Erosion Strategy	42
	8.13	Climate Change Strategy	43
9		oing Watch over Jalunji-Warra Bubu and Jalun	
10	Refe	rences	45
11	Appe	endices	46



# Acronyms DEHP Department of Environment and Heritage

	Protection (Queensland)
DERM	Former Department of Environment an Resource Management (Queensland)
GBRMPA	Great Barrier Reef Marine Park Authorit
IPA	Indigenous Protected Area
IUCN	International Union for the Conservation of Nature
QPWS	Queensland Parks and Wildlife Service
SEWPAC	Department of Sustainability, Environment, Water, Population and Communities (Commonwealth)
TUMRA	Traditional Use of Marine Resources Agreement
WTMA	Wet Tropics Management Authority



# Glossary

Eastern Kuku Yalanji Words used in this Plan are listed below. Definitions are from the Kuku Yalanji Dictionary (Bloomfield *et* al 1986). We have not included place names here or some of the animals and plants only mentioned once in this plan.

Bama an Aboriginal person

bana (fresh) water

bayan house

bubu land; a person's country – where he or she belongs

bundangka state of being

jalun sea

karrangkal coral reef
kirbaji dugong
kurranji cassowary
madja rainforest
mangurru mangrove

marra cycad nut which is edible if you prepare it the right way

minya meat, meat animal

ngalbal open forest

ngawiya turtle

Ngujakura Dreaming, Aboriginal lore

ngulkurr good, well, not sick

wabul pied imperial pigeon (Torres Strait pigeon)

wawu wawurr glad

waybala white person

wukay a type of edible yam

# 1 Our Vision for Jalunji-Warra Bubu and Jalun

Jalunji-Warra ("sea country people" in our Eastern Yalanji language) Country takes in land and sea south of Cooktown and north of Port Douglas in far north Queensland, including the Daintree coast and part of the Great Barrier Reef. Our vision for our Country is Bama Ngulkurrku Wawu Wawurrku Bundangka Bubungu Jalunbu\* -Healthy Mob, Healthy Land and Sea.

#### **Healthy Mob**

"Going back on Country means healthy Bama." Marie Creek, Jajikal, 23 August 2011

Many of our Jalunji-Warra (or Jalunji or Jalunwarra) Bama (Aboriginal people) are sick today. Getting back on Country, living off it and looking after it again are ways to get our people healthy again.

#### **Healthy Land**

"See our bubu as it is today – it's beautiful. That's because the old people looked after it. We want to look after it and keep it that way too." Lizzie Olbar, Jajikal, 23 August 2011

Our bubu (land), with its animals and plants is famous around the world. In some ways it has been damaged since waybalas (Europeans) arrived. This plan shows how we will look after it to keep it healthy again.

#### **Healthy Sea**

"The management of sea Country should be given back to Bama. Together, we'll manage our sea Country, teaching and training our children", Jalunji Traditional Owners at Bloomfield Hall, 12 December 2011.

Our jalun (sea) contains our part of the Great Barrier Reef, islands and a huge number of different animals. Many sea Country places and animals have cultural importance. This plan shows how we will claw back our Traditional role as custodians of our jalun to keep it healthy.

\* Eastern Kuku Yalanji words are italicised throughout, with the English term in brackets the first time. However, words that have no English equivalent, such as Jalunji-Warra, are not italicised.





# 2 The Story of our Indigenous Protected Area (IPA)

Jalunji-Warra People have always looked after our *bubu* and *jalun* (Map 1) according to our traditional Jalunji-Warra culture, law/lore and custom. On 10 June 1770, James Cook's ship Endeavour struck Endeavour Reef in our Country; "I named the north point Cape Tribulation, because here began all our troubles," wrote Cook in his journal. Soon afterwards, many waybala (Europeans) arrived in our Country. Since the waybala arrived, there have been many changes, but we have kept our connection to Country, maintained our culture and continued to care for our *bubu* and *jalun*.

This IPA has grown out of work we have been doing for many years, especially through native title and agreement-making since 1994.

# 2.1 The Eastern Kuku Yalanji Native Title Determination and Indigenous Land Use Agreements (ILUAs)

Jalunji-Warra and the other Eastern Kuku Yalanji clans lodged a native title claim in 1994 over land which was mainly timber reserve and unallocated state land. In 1997, Eastern Kuku Yalanji proposed a settlement with the Queensland government which was agreed to by most parties in 2005 (Cape York Land Council and Queensland Government 2007). To put the settlement in place, we signed 15 ILUAs with many different organisations including the Queensland government, Cook Shire Council, Douglas Shire Council (now Cairns Regional Council), Telstra, Ergon, the Wet Tropics Management Authority (WTMA) and others in 2007. In the same year, the Federal Court of Australia recognised the Eastern Kuku Yalanji People's native title rights and interests over 126,900 hectares of our *bubu*.

As part of the Determination and ILUAs, Jabalbina Yalanji Aboriginal Corporation (Jabalbina) was established as the Registered Native Title Body Corporate for our native title and as the sole grantee of the Jabalbina Yalanji Land Trust holding our Aboriginal freehold land. It has since become our registered Cultural Heritage Body. Jabalbina means "home of our ancestors".

Jabalbina looks after our native title interests, land rights, cultural heritage matters and agreements and is responsible for supporting our planning and other work for our IPA.

Our ILUAs resulted in different types of land tenure on our *bubu* (see Map 2). The main ones are:

#### Aboriginal freehold under the Aboriginal Land Act 1991 ("Pink Zone")

Pink Zone land is the main area for us to move back on to our *bubu*, to build houses, grow gardens and orchards and set up businesses. We will need approvals from Councils for some activities, and some of our Pink Zone is inside the Wet Tropics World Heritage Area. We have a Pink Zone Cooperative Management Agreement with WTMA about how we develop and use this land. Our draft Community Development Plans and Activity Guidelines set down guidelines for building *bayan* (houses), clearing for driveways, putting in gardens, taking *bana* (freshwater), managing waste, and other things inside the World Heritage Area. Jabalbina can provide more information for Jalunji-Warra Bama who want to move onto our Pink Zone.

We have Pink Zone land at *Muliku* (Trevethan), High Bank, *Jajikal* (Ayton), Kangkiji, the coastal side of Georges Yard, Thornton Beach, Baileys Creek, *Kaba Kada* (Cow Bay) and Forest Creek Road.

#### Aboriginal freehold – Nature Refuge ("Yellow Zone")

The Yellow Zone is land with high natural and cultural values that we have agreed to manage as a Nature Refuge through a Conservation Agreement under the *Nature Conservation Act 1992* and a Cooperative Management Agreement under the Wet Tropics Management Plan. We have Yellow Zone land at Trevethan, on the hills south of Banabila and at the South Arm of the Daintree River. We do not currently have resources to manage the Yellow Zone, and plan to use our IPA management plan to get resources to better care for this part of our *bubu*. We have agreed Activity Guidelines with the Department of Environment and Heritage Protection (DEHP) and WTMA about using the Yellow Zone and how DEHP will support us to manage it.





**Map 1** – Jalunji-Warra Land and Sea Country with Traditional family clan estates (left) and **Map 2** - the Eastern Yalanji ILUA area with tenure changes, main roads, towns and property boundaries (right)

#### National Park ("Green Zone")

The area of national parks was increased as part of the ILUAs, and the Green Zone (Daintree, Ngalba Bulal and Black Mountain National Parks) is now the largest land tenure on our bubu. Along with neighbouring Kuku Nyungkal Traditional Owners, we have made a claim under the Aboriginal Land Act to become the legal owners of the former Cedar Bay National Park (now part of Ngalba Bulal National Park). We are able to exercise our native title rights and interests on national parks, including camping, hunting, fishing, gathering, having dogs with us, burning, maintaining springs and wells, being buried and conducting ceremonies and other cultural activities, according to Activity Guidelines agreed with QPWS and WTMA. QPWS will consult with us before it undertakes certain activities on national parks, including giving permits to scientists to conduct research, giving tour companies permits to bring tourists, or building walking tracks or other infrastructure on our bubu. We want to be more involved again in managing our bubu that is now inside national parks in partnership with QPWS.

#### Ordinary freehold

Jabalbina holds two ordinary freehold blocks at *Jajikal* (Ayton) and one at *Kulki* (Cape Tribulation).

#### Reserves under the trusteeship of Jabalbina Yalanj Aboriginal Corporation ("Purple Zone")

There are 8 reserves on Jalunji-Warra *bubu* that we are sole trustees over. These include 3 large reserves in the Weary Bay and 2 in the lower Daintree River areas, and smaller reserves at *Kaba Kada* (Cow Bay), Baileys Creek and Thornton Beach. We are joint trustees with Cairns Regional Council for another 4 reserves at Blue Pool, Wonga Beach and 2 small reserves in the Noah Head area, and joint trustees with Cook Shire for a reserve at Weary Bay (Appendix 1 lists the reserves to be managed under the Eastern Kuku Yalanji IPA Stage 2 – Jalunji-Warra Land and Sea Country. We currently have very limited resources

to manage these reserves, some of which are popular visitor areas, and plan to use our IPA management plan to get resources to better care for them again.

#### 2.2 Parks on our Jalun

Marine Parks have also been declared over our *jalun* without consultation with us. These are the Great Barrier Reef Marine Park, a Commonwealth park which covers our *jalun* below low tide and the Great Barrier Reef Coast Marine Park, a State park which covers our Country between low and high tide, including beaches, drying reef flats and rock pools. The Hope Islands National Park includes *Burrira* (East and West Hope Islands), Struck Rock and *Yibuy Karrbaja* (Snapper Island). Unlike the remainder of our Country, Hope Islands National Park is included in the Cape York Peninsula Heritage Act 2007, which means it is available to be returned to us as Aboriginal freehold land to be jointly managed by us and QPWS.

### 2.3 The Eastern Yalanji IPA Consultation Project

In 2008, Jabalbina was funded by the Commonwealth Government to consult with Eastern Yalanji *Bama* about establishing an IPA over Eastern Yalanji Country. Some of the main reasons why *Bama* wanted an IPA were:

• To put Country back together – our Country has been divided up into land and sea, and into Green, Yellow and Pink zones, but we see our Country as one. An IPA will help us put it back together, through us planning for and managing our Country all together. It will help put together all of the different plans and projects that are happening on our *jalun* and *bubu*.

- For Traditional Owner-driven planning there are lots of planning projects undertaken on our Country, but often they are being done by governments or Councils, and we are in a position of being consulted and responding to what is already happening. Our IPA will be driven by Traditional Owners, and we will consult with others about it.
- To get resources to manage our Jalun and Bubu some of our bubu has been handed back to us to manage, and we need resources to look after it. We also want to be involved again in managing the rest of our bubu and jalun that is presently being managed by other people.

In October 2009, a large number of Eastern Kuku Yalanji Traditional Owners met in Mossman and decided to go ahead with a staged, clan-based IPA. Stage 1 is Kuku Nyungkal Country, our neighbours in the north of Eastern Yalanji Country, and Stage 3 will now be Yalanji Land and Sea Country to the west and south of us.

### 2.4 The Jalunji-Warra Stage of the Eastern Kuku Yalanji IPA

In May 2011, it was decided that Stage 2 of the Eastern Yalanji IPA would be Jalunji-Warra Land and Sea Country. More than 60 Jalunji-Warra Traditional Owners met at *Kaba Kada* (Cow Bay) for 3 days in July 2011 and started working on this plan. The Jalunji-Warra IPA Steering Committee and other Jalunji-Warra Elders and Traditional Owners met at Bloomfield Hall in December 2011 and reviewed the draft plan, making some changes. Muku Muku Warra (Kuku Buyun) Traditional Owners attended this meeting and proposed that their land and sea Country including Black Mountain (shared with Kuku Nyungkal), *Muliku* (Trevethan) and Amos Bay be included in the Jalunji-Warra Stage of the IPA, and this was agreed.

Our Bama Ngulkurrku Wawu Wawurrku Bundangka Bubungu Jalunbu Plan sets out how we will keep looking after our bubu and jalun into the future according to our culture, law/lore and custom.







Jalunji-Warra Bama working on the IPA management plan: at Cow Bay in July 2011 (top), Bloomfield Hall in December 2011 (centre) and on sea country planning at Wujal Wujal in April 2011 (bottom)



# 3 The Area of our IPA (Map 3)


Jalunji-Warra Country runs from around Walsh Bay and Cairns Reef in the north down to around the Daintree mouth in the south. Jalunji-Warra Elders will discuss the Traditional ownership of land and sea Country south of Daintree heads including Wonga and Newell beaches and *Wungkun* (Low Isles) with our neighbours. Our land includes the coastal plains and foothills up to the top of the coastal mountains. Amos Bay, *Mangkalba* (Cedar Bay), *Balabay* (Weary Bay) and the Daintree coast are all part of Jalunji-Warra Country. Our sea Country extends to the eastern edge of the outer Great Barrier Reef. It includes *Burrira* (Hope Islands), Endeavour Reef, Agincourt Reef, Undine Reef, Tongue Reef and *Yibuy Karrbaja* (Snapper Island).

Our IPA area is 2843 hectares in area. It is made up of:

- our Aboriginal freehold nature refuge (yellow on Map 3; 1184ha); and
- reserves that we have sole trusteeship over (purple on Map 3; 1659ha).

Our proposed co-management area (green on Map 3) includes the protected areas that we plan to co-manage with our partner agencies (See Strategy 4 – Stakeholder Engagement Strategy). This area is approximately 477,650 hectares in area. It is made up of:

 Black Mountain, Hope Islands and parts of Ngalba Bulal and Daintree national parks within our Country, managed by QPWS;

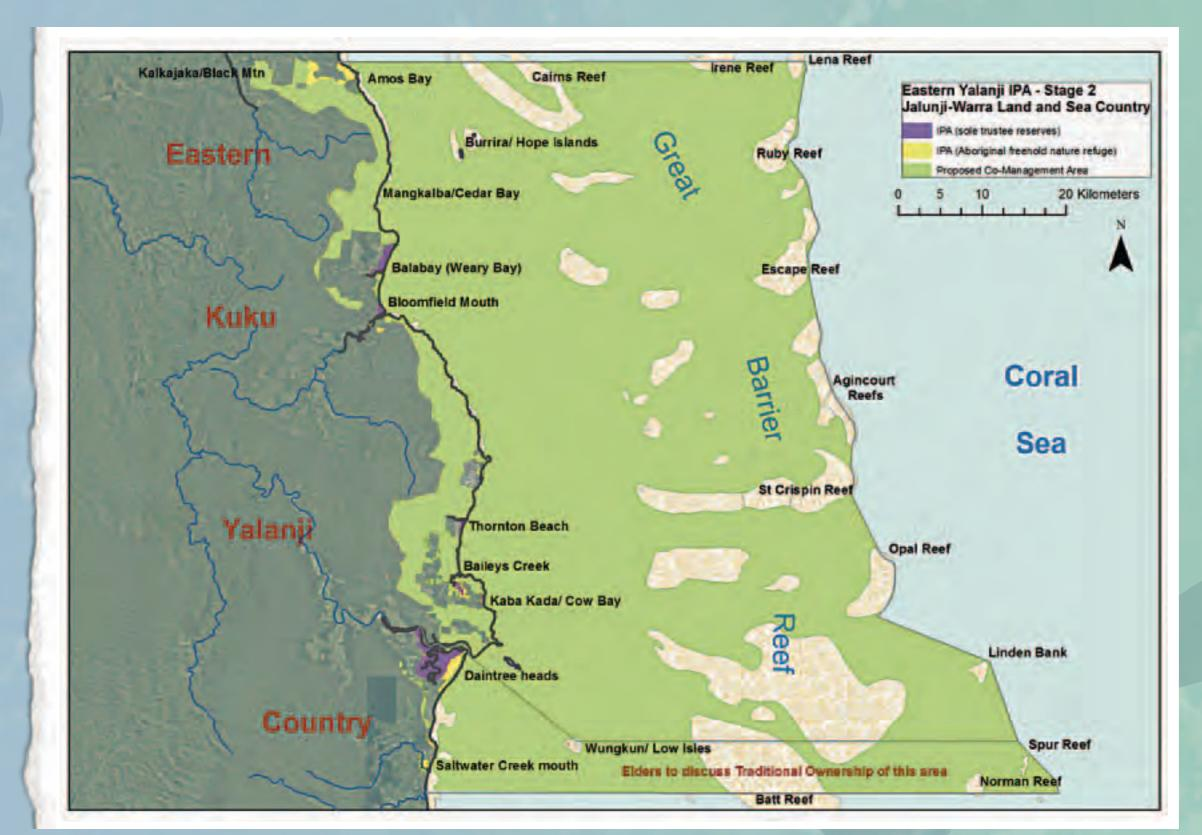


- Parts of the Great Barrier Reef Marine Park and Great Barrier Reef Coast
  Marine Park within our Country, managed by the Great Barrier Reef
  Marine Park Authority (GBRMPA) and the Queensland Parks and Wildlife
  Service; and
- Reserves that have joint trusteeship over with either Cairns Regional Council or Cook Shire Council (see Appendix 2).

We have not included the ordinary freehold and Pink Zone Aboriginal freehold, because we want these areas to be available to ourselves and future generations of Jalunji-Warra Bama for living on and running business, which might not be consistent with managing them as protected areas. There are also large areas of ordinary freehold owned by other people that are not part of our IPA; some of these properties are already managed for conservation by their owners, and we will talk with them about becoming part of our IPA in the future.

Jalunji-Warra bubu and jalun contains several different family estates: Muku Muku (Kuku Buyun), Jajikal, Banabila/Kangkiji and Kulki/Kaba Kada. We will also talk with our neighbouring clan groups about working together to manage shared land and sea Country around the edges of our IPA.





Map 3 – Area of the Eastern Kuku Yalanji IPA Stage 2 – Jalunji-Warra Land and Sea Country



# 4 International categories for our IPA

We understand that our IPA needs to identify an IUCN (International Union for the Conservation of Nature) management category that best fits with how we want to manage our Country. There are six IUCN management categories, and we looked closely at three of them when planning our IPA:

#### Category II – National Park

To protect natural biodiversity along with its underlying ecological structure and supporting environmental processes, and to promote education and recreations

#### Category V – Protected Landscape/Seascape

To protect and sustain important landscapes/seascapes and the associated nature conservation and other values created by interactions with humans through traditional management practices.

#### Category VI

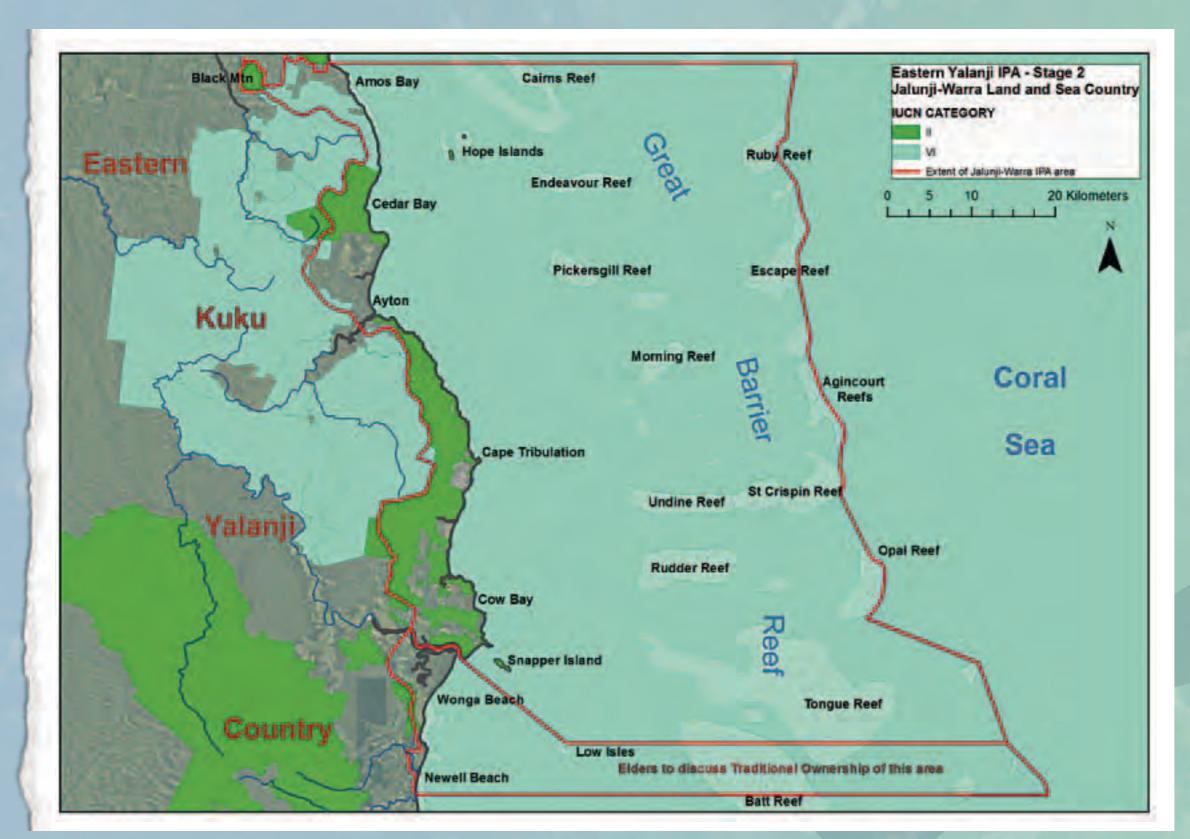
To protect natural ecosystems and use natural resources sustainably, when conservation and sustainable use can be mutually beneficial.

Currently our protected areas are either Category II (national parks that existed before 2011) or Category VI (marine parks and national parks or nature refuge that were part of Monkhouse Timber Reserve before 2011) (Map 4).

We would like to dedicate our IPA as Category VI. This category best allows us to continue to sustainably use our natural resources through ongoing Traditional hunting, fishing and gathering, and reviving management of ecosystems on our *bubu* through Traditional burning. Category VI is consistent with Jalunji-Warra Traditional management and aspiration to again manage the whole of our *bubu* and *jalun* together as a landscape/seascape, maintaining both its natural biodiversity and our Jalunji-Warra culture.







Map 4 – Area of the Eastern Kuku Yalanji IPA Stage 2 – Jalunji-Warra Land and Sea Country



# 5 Decision-making for our IPA

# 5.1 Jalunji-Warra decision-making structure

The Jalunji-Warra clan is made up of Traditional Owner families for the *Muku Muku (Kuku Buyun)*, *Jajikal, Banabila/Kangkiji* and *Kulki/Kaba Kada* areas (see Map 1). Traditional Owners from each of these four groups have nominated their representatives for the Jalunji-Warra IPA Steering Committee. This Committee will make decisions for our IPA in consultation with Elders and other Jalunji-Warra Traditional Owners.

Jabalbina will support us in managing our *jalun* and *bubu* according to our *Bama Ngulkurrku Wawu Wawurrku Bundangka Bubungu Jalunbu* Plan. One of our main goals is setting up a ranger service to do a lot of this work (see Strategies and Actions for our IPA and Implementing our IPA below).

When dealing with Jalunji-Warra Bama about our IPA, all agencies, researchers and other parties must follow the principles of international instruments that Australia has signed or supported and AIATSIS guidelines on ethical standards for research incorporated by the Jalunji-Warra Bama in their protocols for consultation, negotiation, agreements and research studies. In particular the following should be included: Free, Prior and Informed Consent (FPIC); Access and Benefit Sharing; 8(j) and 10(c) of the Convention of Biodiversity; Guidelines on Ethical Research in Australian Indigenous Studies.

The diagram opposite shows how we will set up our decision-making structure for our IPA.

Our Jalunji-Warra IPA Steering Committee will have some Elders on it and some of our younger *Bama* too. They will need to talk with all of our Elders and families before making decisions about our IPA.

# 5.2 Sharing our *bubu* and *jalun* with other decision-makers

We now have other land and sea management decision-makers within

the area of our *Bama Ngulkurrku Wawu Wawurrku Bundangka Bubungu Jalunbu* Plan. These are:

- Wet Tropics Management Authority (WTMA) for the Wet Tropics World Heritage Area;
- Queensland Parks and Wildlife Service (QPWS) for National Parks and Marine Parks;
- Great Barrier Reef Marine Park Authority (GBRMPA) for Great Barrier
   Reef Marine Park (sea Country below low tide)
- Cook Shire Council and Cairns Regional Council for reserves where they are joint managers with us.

Other groups involved in land management on our Country include Terrain Natural Resource Management (south of Bloomfield River), Cape York Natural Resource Management (north of Bloomfield River), Fisheries Queensland and the Nature Refuge branch of DEHP.

We want to set up partnerships with all these managers to help implement our Healthy Mob, Healthy Land, Healthy Sea Plan (Picture 1 opposite). Partnerships need to make sure that Jalunji-Warra *Bama* are in the driving role in managing our *bubu* and *jalun*.

# 5.3 International category for our governance

IPAs need to have an IUCN (International Union for the Conservation of Nature) governance category that best describes the decision-making arrangements for the Traditional Owners. There are four IUCN governance categories:

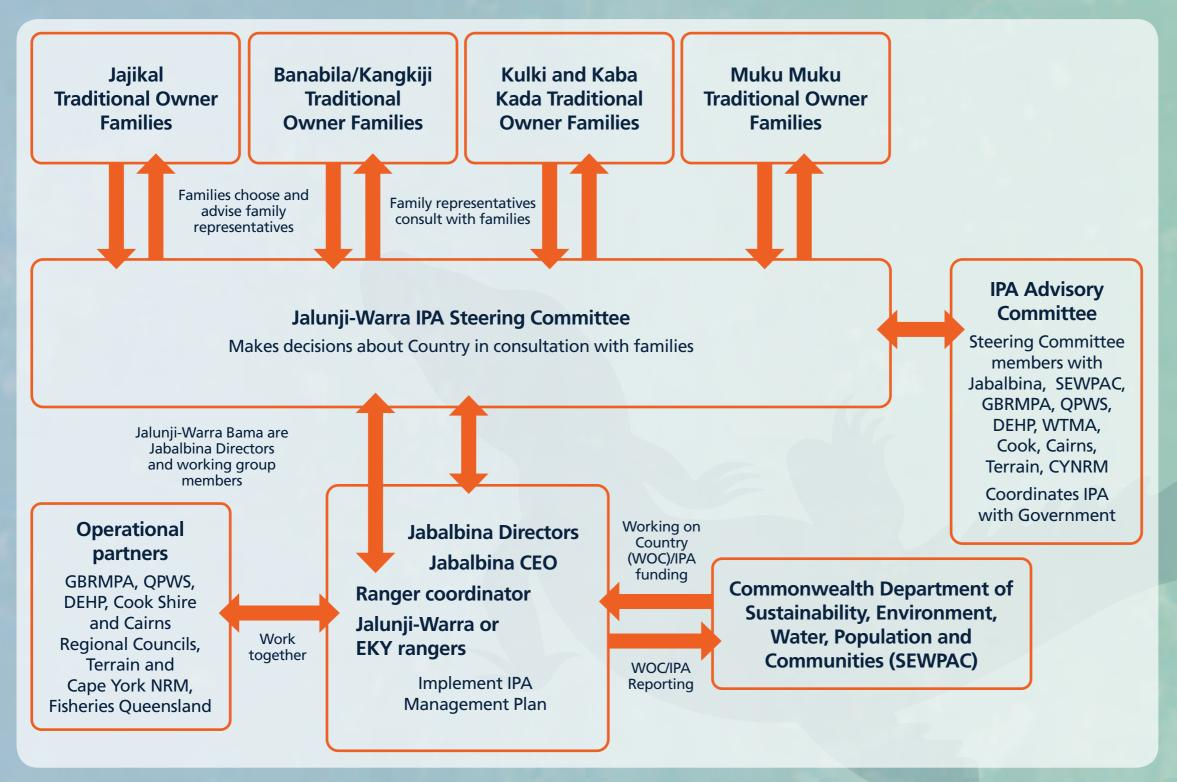
- A. Governance by government
- B. Shared governance
- C. Private governance
- D. Governance by Indigenous peoples and local communities.

Our Eastern Kuku Yalanji IPA involves Indigenous governance on the Yellow Zone and reserves where Jabalbina is sole trustee, and shared governance

on the National Parks, Marine Parks and reserves where Jabalbina and local Councils are joint trustees.

It is new for IPAs to involve shared governance, and we will work out management arrangements with the other agencies. Other plans, such as National Park management plans, will need to be consistent with this *Bama Ngulkurrku Wawu Wawurku Bundangka Bubungu Jalunbu* Plan.

As our IPA will be co-managed with other agencies, there is a need for agreements to be reached or under consultation and negotiation on the management of our *bubu* and *jalun*. Our Strategy 4 – Partner Engagement Strategy outlines how we will work with agencies to manage our *bubu* and *jalun*.



**Picture 1** – Our decision-making structure for our IPA



# 6 Jalunji-Warra Bubu and Jalun – Our Values

Our vision is to keep our Jalunji-Warra Bama, our *jalun* and our *bubu* healthy. To do this, we need to look after our culture and everything that belongs in our land and sea Country. Our values that we talk about below are the things that are important to us and that we want to look after. We list them separately below, but they are all connected. Part of a strong Jalunji-Warra culture is practicing Traditional Jalunji-Warra land and sea management, which means looking after plants, animals and their habitats, both on land and sea.

We list our values in two groups like this:

- Healthy Jalunji-Warra Bama, Culture and Traditional management
  - 1. Our lore
  - 2. Our Traditional knowledge
  - 3. Our cultural activities
  - 4. Our language
  - 5. Our sacred sites
- Plants, animals and their habitats
  - 6. Our bubu
  - 7. Our waterways
  - 8. Our coastline
  - 9. Our jalun and reef
  - 10. Our islands

# Healthy Jalunji-Warra Bama, Culture and Traditional Management

"Healthy Bama means Bama living on Country, living off the land and the sea – collecting and gathering bush food and medicine, and looking after our Country again – like burning again, looking after our animals." Marie Creek, Jajikal, 23 August 2011 Jalunji-Warra Bama need to be on Country practicing culture including Traditional land and sea management. This keeps our *Bama*, our *bubu* and our *jalun* healthy. We have many obligations and responsibilities for our land. These include our lore, our Traditional knowledge, our language, our cultural activities and our sacred sites.

#### 6.1 Value 1 - Our Lore

Our lore comes from our Country and our ancestors. We follow our *Ngujakuramun*, our Dreaming, which gives us the rules for respecting our Country and each other. We have strong rules that stones and other things must not be removed from our Country. There are rules about how plants and animals can be taken and shared between families. When *Ngujakura* rules are broken there can be a lot of suffering—both people and Country get sick.

Our management is based on our stories of the plants and animals, our story places, and our seasonal calendars.

Our *bidgarr* and *mulkal-mulkal* (totem and moiety) and our cultural connections to *bubu* through food, law/lore, healing, medicine and ceremonies are part of our identity. Knowing our family relationships, our roles, responsibilities and obligations to be on Country is part of caring for Country. We need to be on Country to properly understand our Traditional connections to Country, and Traditional boundaries of our estates.

Our kinship system requires us to maintain respect for Elders across all families. We follow rules for sharing and caring between all clans and families. We have rules about adopting people into our clans and families, and about how adopted people can take up responsibilities. Elders' roles are important in all decision-making.







**Getting mayi (food) on Country:** spearing kuyu (fish) at Mangkalba (Cedar Bay), digging for jarruka (orange-footed scrub fowl) eggs near the Cycad patch, fishing at Kangkiji (right).

### 6.2 Value 2 - Our Traditional Knowledge

Our Jalunji-Warra Traditional ecological knowledge shows us how to look after land and sea Country. Our lore about cultural sites, about how to collect bush foods and how to cook foods on open fires, to make *marra* (cycad nut) and *wukay* (hairy yam), comes from our old people and our Country and shows the way to care for *bama* and *bubu*. *Ngujakura* has seasonal calendars about hunting and using special places, for example when we can hunt *ngawiya* (turtle) and other important foods. Womens' birthing practices are taught through women's lore. Our lore is kept alive through talking and listening, painting, crafts, books, photos, videos and digital media on computers. We are involved in cultural heritage recording projects to keep our lore alive.

Fire is an important part of our Traditional land management. We used it to maintain different types of habitats on our Country – rainforest, open forest and grassy areas to provide habitat for different plants and animals.

### 6.3 Value 3 - Our Cultural Activities

Our cultural activities are an important part of caring for Jalunji-Warra bubu and jalun. We conduct smoking ceremonies to introduce people onto Country. We burn different types of leaves and bark for different ceremonies, for example when people pass away or for storms, so that we can go out sea hunting. Our old people danced to welcome people to country and to celebrate special events. We have ceremonies, dances and music for our totems, which are also plants and animals. There are different ceremonies for men and women.

# 6.4 Value 4 - Our Language

Jalunji-Warra *Bama* speak the Eastern Kuku Yalanji language, and keeping the language alive is an important part of Jalunji-Warra culture. When we are on Country we need to call out to the old people in Yalanji. There are many things about looking after our *bubu* and *jalun* that are hard to say properly in English. Speaking our language on Country, writing and reading our language, is important for *Bama*, *bubu* and *jalun*. Signs with Yalanji names for places, plants, animals and stories are important for educating people about our language and keeping it alive.

### 6.5 Value 5 - Our Sacred Sites

All of our *jalun* and *bubu* is important. Some places have particular rules. Our *Ngujakura* tells us who can go to certain places on Country and how to behave in certain places. Some places are only for men, other places are only for women. Some places should not be visited. Food should not be taken from some places. We need to let visitors know that it is not safe to go into some places. We have agreed with QPWS that *Marbaymba* (Rattlesnake Point) and *Ngalbanga* (Cowie Beach) are Restricted Access Areas under the Nature Conservation Act; these places are closed to visitors for cultural reasons.

Springs and wells are important places for *Bama* and animals to drink, and also have cultural importance. Cleaning and maintaining water flows in springs and wells is an important part of Jalunji-Warra Traditional management.

Burial places are important places for us to manage. Many Jalunji-Warra *Bama* want to be buried on Country when they pass away.

Places that show our Traditional land and sea management, such as the fish trap near Snapper Island, are important.

**Elders passing on knowledge** is the key to looking after all of these values. Maintaining healthy Jalunji-Warra Bama, culture and Traditional management

all depend on our older *Bama* passing down information to our younger *Bama*. Jalunji-Warra Elders need to pass their knowledge about our lore, Traditional knowledge, cultural activities, language and sacred sites on to younger generations. This needs to be done on Country. Elders are the *majamaja* (bosses) of our knowledge. Knowledge can be passed down through trips on Country, as well as by recording and storing knowledge through videos, photos, maps and painting.

### Plants, Animals and their Habitats

All native plants and animals on Jalunji-Warra *bubu* and *jalun* are important. Many different plants and animals are used for food, medicine and for cultural practices, and appear in our stories, totems, dances, songs and artwork. All these plants and animals should be able to live and be healthy on our country.

Our Country, both *bubu* and *jalun*, is famous around Australia and the world as the place where the "rainforest meets the reef". Our Country has a very high biodiversity of different animals and plants. The World Heritage listing of both our land and sea Country shows our strong land and sea management over thousands of years, protecting our landscapes and seascapes and the plants and animals that live here.

Our Country is all connected, but we have listed different areas below: our bubu, waterways, coastline, jalun and reef and our islands.







**Important places on Jalunji-Warra Country:** Pool on Tachalbadga Creek that is affected by silt from traffic on the Bloomfield Track (left); well at Banabila that needs to be cleaned out (centre); Kalkajaka (Black Mountain) (right) is a significant place that visitors should not enter.



### 6.6 Value 6 - Our Bubu

Our *bubu* includes some *madja* (rainforest) and smaller areas of *ngalbal* (open forest) country. Our *bubu* goes from the coastline up to the top of the mountains. In some places our mountains rise up out of the jalun; in other places there are coastal plains.

We have some of the wettest tropical rainforest in Australia, especially around the Noah and Cooper Creek catchments. Scientists have found that areas of our madja in these areas is some of the oldest rainforest in the world, with more than half of the world's primitive flowering plant families found here. Our bubu has a very high biodiversity of vegetation types, including rainforest, open forest, swamps and shrublands and heathlands on rocky headlands and mountain peaks. The Queensland Herbarium lists at least 74 different regional ecosystems, or vegetation types, on our mainland bubu (see Appendix 2 – Regional Ecosystems on Jalunji-Warra Bubu). It is very important that we look after these different vegetation types; 11 of them are listed as endangered and 50 are listed as being of concern by the Herbarium (see Appendix 2). These threatened vegetation types are the habitat (living areas) for many different plants and animals. It is not known yet how many different types of plants are on our Country; almost 1000 plant species are recorded from Ngalba Bulal National Park and about 1350 from Daintree National Park (DERM 2012), but no complete plant survey has been done yet for this park or other parts of our Country. There are 167 plants listed as being of conservation significance (see Appendix 3 – Threatened Species

on Jalunji-Warra *Bubu* and *Jalun*), including 16 endangered plants, some of which are only found on Jalunji-Warra *bubu*.

We use many different types of plants. Some important plants for food, medicine and cultural practices are *bikarrakul* (candle nut), *jun-jun* (ginger), *jungka* (cherry), *bujabay* (walnut), *bungkay* (small cycad), *ngakun* (flame tree), *banday* (green plum), *buyku* (paperbark), *marabal* (small paperbark), *yumu* (bottle brush), *marra* (cycad), *janbal* (quondong), *wukay* (yam), *julbal* (fig), *walbul walbul* (river cherry), *ngadimurri* (grass tree), *mili* (stinging tree), *jujubala* (iron wood), *babajaka* (blood wood), *wanjakan* (turpentine), *wuju* (mat rush), *jikan* (blady grass), *marrku* (Cedar Bay cherry), *kulkurr* and *wawu-kunanga* (long beach yam).

There are not good records of the different animals living on our *bubu*, but the biodiversity is also very high. QPWS has listed 58 threatened species in Daintree National Park, 70 in Ngalba Bulal National Park and 15 in Black Mountain National Park (QPWS unpublished), although parts of these national parks are the *bubu* of other Yalanji clans. Appendix 3 lists 37 species of conservation significance on our *bubu*; some of these are only found on our *bubu*. Along the Daintree coast are the most important living areas for *kurranji* (cassowary) left in the Wet Tropics. Other important animals include *kulngu* (bandicoot), *jarrabina* (tree-climbing kangaroo), *diwan* (brush turkey), *jarruka* (scrub hen), *jarba* (snakes), *ngankin* (echidna), *bulnja* (owls), *murramu* (dingo) and *kambi* (flying fox).









**Some important animals of Jalunji-Warra Country:** (from left:) cling goby (photo: Brendan Ebner); green turtle (R.P. van Damm), cassowary (WTMA), cassowary eggs (WTMA)

### 6.7 Value 7 - Our waterways

Our waterways are very important places on our *bubu*. The Bloomfield and Daintree estuaries are part of our Country, and we have many rainforest creeks, including upper Trevethan Creek, Gap Creek, Emmagen Creek, Noah Creek and Cooper Creek. There are sacred sites along our creeks. There are Yirrmbal (rainbow serpent) story places along our waterways. Some sacred sites are for men only, such as the Yirrmbal place at *Muliku* (Trevethan Falls), or for women only such as Blue Pool, with one family line as Traditional custodians. Some are healing places. Visitors need to be especially careful to talk first with Traditional Owners before going to waterways.

Waterways are important for many animals like *kuyu* (fish) and freshwater prawns (*wukuju*). Scientists have recently found new species of cling-goby fish in our creeks. Some of these fish may only live in creeks along the Daintree coast and could go extinct if anything happens to their habitat. We need to continue to look after these fish. *Bilngkumu* (estuarine crocodiles) are important story animals, and part of our culture, although there are too many *bilngkumu* now in places where Bama live. We want to be involved in managing these numbers in a traditional way.

Estuaries are important fishing and hunting areas for our *Bama*, but we need to look after the animals that live there too. For example, Jalunji-Warra Elders have made a voluntary agreement that we will not fish in the Cooper Creek

mouth and want to educate others about our decision.

We also have important wetlands. The fan palm forests in Alexandra Bay and the mangrove forests of Alexandra Bay and the Lower Daintree River are listed as nationally important wetlands (SEWPAC 2011).

### 6.8 Value 8 - Our Coastline

Mangurru (mangrove) and mudflat areas are very important breeding areas for *kuyu* (fish) and other important food animals like *yulba* (saltwater mussel), *kiju* (mud crab) and *duwungka* (worm living in dead mangrove trunks).

Rocky coastlines are important places for shellfish like *kunkun* (periwinkle), *marrbu* (oyster) and *nikar* (oyster).

Our beaches have great cultural importance. Some of our beaches are very popular visitor areas, like Wonga Beach, *Baku* (Cape Kimberley), Kaba Kada (Cow Bay), Thornton Beach, Noah Beach, Myall Beach, *Kulki* (Cape Tribulation Beach), *Ngamujin* (Emmagen Beach), *Kaway* (South Cowie Beach), *Balabay* (Weary Bay) and *Mangkalba* (Cedar Bay). Beaches are also important places for us to gather *bulkiji* (pipi shells), *julul* (razor shell) and *ngulumuku* (other shellfish). *Ngawiya* (turtle) nest on our beaches, although this has reduced over the years.







Jalunji-Warra coast: (from left) southern Jalunji-Warra coastline from Cape Kimberley to Noah Head, Daintree River estuary, mangroves at Kaway (WTMA).

# 6.9 Value 9 - Our Jalun and Karrangkal (Reef)

Our *jalun* has many fringing reefs along the coast and larger reefs that are part of the Great Barrier Reef. These are very important areas for *kuyu* (fish), *ngawiya* and other animals. Our jalun is the home for threatened *kuyu* (fish), *yalmburrajaka* (whale) and *ngawiya* (sea turtle) species (see Appendix 3). Some animals live part of their lives on our reef and travel to other places in the southwest Pacific Ocean; we have an obligation to make sure our reef keeps supporting them. There are also small areas of seagrass beds that are important for *kirrbaji* (dugong). There are not usually enough *kirrbaji* in our *jalun* for us to hunt them for *minya* (meat).

Under the *Ngujakura*, other Yalanji clans talk with us before fishing and hunting in our *jalun*, and we talk with them before hunting on their *bubu*.

Many stories connect our *bubu* and our *jalun*. Like our *bubu*, our *jalun* is full of story places and sacred sites, including Yirrmbal (rainbow serpant) places. For example, it is very dangerous to eat seafood from the *jalun* at *Marbaymba* (Rattlesnake Point).

### 6.10 Value 10 - Our Islands

Our islands are cays of sand and coral (East and West Hope Islands, Low Isle and Woody Island) or rocky continental islands (Snapper Island and Struck Rock).

Our islands can be important places for animals to take refuge. More than 15,000 wabul (pied imperial pigeons) nest each year on West Hope Island, and there are smaller numbers nesting on Snapper Island and Woody Island (DERM 2011). Many seabirds and *kambi* (flying foxes) roost and nest on our islands, where they are safe from mainland predators. Some seabirds such as beach stone-curlews are now threatened (see Appendix 3 - Threatened Species on Jalunji-Warra *Bubu* and *Jalun*), and we have agreed not to hunt spectacled flying foxes, because they are now a threatened species.

Snapper Island has important springs and an area of grassland that we have maintained with our fire management; grasslands are now rare on our Country. Low Isles is a refuge for *ngawiya* and other animals and has an important *yawu* (stingray) story place.



# 7 Jalunji-Warra Bubu and Jalun – Threats

The arrival of waybalas has brought many changes for our Bama and our Country. Many of these changes are bad, and we call them threats in this plan. All the values above are threatened. Some things are a threat to more than one of our values (see Table 1). Like the values, some of the threats are connected. Sometimes we are not sure what threat is damaging our Country. For example, there are less bulkiji (pipi shells) to gather on beaches like Balabay (Weary Bay) now; this could be caused by 4WDs driving on the beach or some other threat. There could be many different reasons why ngawiya (turtles) are not laying as much on our beaches now. We list some of the main threats to our Bama, our jalun and our bubu below:

### 7.1 Threat 1 - Not being on Country"

The only place where Jalunji-Warra culture and Traditional management belong is on Jalunji-Warra Country. Our people have gradually been moved away from Jalunji-Warra Country since the 1870s, when beche de mer and trochus fishermen began working along our coast, recruiting our Bama (sometimes by force) to work as divers and lugger crew. Around the same time, the coastal plains of our Country that are good for farming, such as Wyalla Plain and Wonga Beach, began to be cleared and planted with bananas, coffee, tobacco or sugar cane. Loggers came to our Country looking for red cedar, and miners passed through our Country to the tin and goldfields further west. We started to work with timber getters, tin miners, fisherman and farmers. Many Jalunji-Warra Bama in the south were moved into the Daintree Mission in the 1940s and then to Mossman Gorge Reserve in the 1960s. After an earlier attempt that failed, a Lutheran mission opened at Wujal Wujal on neighbouring Yalanjiwarra Clan Country in the 1950s. For years many Jalanji-Warri lived at Banabila on the southern side of the Bloomfield River mouth, while many Kuku Nyungkal people lived on our Country on the northern side at Jajikal (Ayton), but by the 1970s, most northern Jalunji-Warra had been moved into Wujal Wujal. A 1978 Lutheran Church report described our feelings like this:

"The Bama are deeply hurt (the degree can hardly be described) that across the years they have been "evicted" from their traditional lands by the encroachment of white settlers. From their traditional hunting grounds they were gradually herded into camps along or near to the Bloomfield River. Finally they have been constricted within the confines of a 250 acre reserve at Wujal Wujal. The depth of their feelings was variously expressed: "We are like a crane standing on one leg (no room for two feet on the ground) on a little island"; "we are like animals in a wild cage".

In the 1970s, 1100 rural living blocks were created along the Daintree Coast, and we have watched many people move onto our Country and build houses. Few of us could afford to buy these blocks and build houses. Other parts of our Country around Wonga Beach, Banabila, Ayton and Wyalla Plain have also been sold as private land. The government divided our Country into different tenures, all belonging to people other than us. Large areas were included in Cedar Bay National Park (now part of Ngalba Bulal National Park) in 1977 and Cape Tribulation National Park (now part of Daintree National Park) in 1981. We were not consulted in these decisions. Similar decisions were made about our *jalun*, which was mostly included in the Great Barrier Reef Marine Park in 1975. The tidal areas were included in the Great Barrier Reef Coast Marine Park in 2004.

Today, some of our Bama live on Country in places like Wonga Beach and Ayton. Many more live away from Country at Mossman, Wujal Wujal, Cooktown or Hopevale, or further away in Townsville, Mackay and other places. Even though Mossman and Wujal Wujal are not far from our Country, they belong to other Yalanji clans, and many Jalunji-Warra Bama living in Mossman and Wujal Wujal want to return to our own Country.

In December 2011, while we were writing this plan, Aboriginal Freehold (Pink Zone) was handed back to us, giving us opportunities to return to live and work on Country. However, there are still very few job opportunities for us on or near our Country, and many of us cannot yet afford to build on our Country.

# 7.2 Threat 2 – Lack of Funding for Rangers and other caring for Country Work

Our ancestors didn't need extra resources to look after Country, but there have been lots of changes since *waybala* arrived. Our Country has changed; there are lots of weeds, pest animals, pollution, climate change, government laws, wrong fishing, erosion and many other new problems that we have to deal with. Our ancestors didn't live in a cash economy, but lived completely off the sea and land. We can't do that now, because of the changes to our Country and because nowadays we also live in the *waybala* world. All Jalunji-Warra Bama can be involved again in caring for land and sea Country, but many of us need to work elsewhere, so it will be very hard to look after Country properly without Jalunji-Warra rangers who are paid to work fulltime caring for our Country.

At the moment we have very little funding to look after our Country. We have been able to get some small one-off grants for on-ground works at Cow Bay Beach Protection Reserve and for cultural heritage survey of our reserves at Weary Bay. These funds are very welcome and have helped us to do some important work, but there is much more to do. Relying on small amounts of funding from different places also means a big workload writing applications and reporting on them, often working to tight timetables that do not suit us. We currently do not have permanent funding to train, equip and employ Jalunji-Warra rangers to look after our Country properly.

We recognise too the rangers from Queensland Parks and Wildlife and other places who are working on our Country. However, there are not enough rangers to look after all of our land and sea Country. Few Jalunji-Warra have been employed as rangers, and we are not involved enough in working with rangers, and there are priorities that have been identified by Traditional Owners that are not being worked on. We want to have our own trained rangers with powers to act on illegal activities on our *bubu* and *jalun*. We also want the opportunity for future Jalunji-Warra rangers, young and older, women and men to be able to access appropriate training.

In some cases there is a lack of information that we could use to apply for funding, for example many of our *Bama* have not filled in recent Census forms, so the real circumstances of our people like training and housing needs are not published. Scientific research findings from our Country are also rarely made available to Traditional Owners. We want ranger exchange programs in place to be able to gain from the knowledge and expertise of other rangers and also for Janunji-Warra rangers to learn from others.

### 7.3 Threat 3 – Lack of Power

This threat is connected to not being on Country and not having resources to look after Country. Our ancestors had full decision-making power in decisions about our *bubu* and *jalun*. We are now locked out of decision-making on parts of our Country, especially private freehold land, because under waybala law their new owners have sole rights to access, use, develop and manage the land. In some cases we are not allowed to go onto land to undertake cultural activities like looking after burial sites or visiting springs and wells to clean them or get water from them, and so we cannot protect them from being degraded and eroded by animals or damaged by development.

On national parks and marine parks we are now consulted about some decisions, but we only have decision-making power about certain types of decisions that directly affect our native title, for example construction of walking tracks. The 2007 ILUAs recognised the Eastern Kuku Yalanji People's rights to be custodians and managers of our *bubu*, and say that we will be involved in national park management and employed as rangers and conservation officers (Cape York Land Council 2007); we will continue to work to make this happen.

Government policies are imposed on our *Bama*, and we are affected by many laws that we were not consulted about. For example, there are many planning laws that make it hard for us to build on our Country.

Our intellectual property has been taken without our permission, and without payment. Our Bama have shown scientists where to find what they are looking for, but we have not been acknowledged as the knowledge

holders or given in return the results of their studies which have helped their academic careers. In some cases we have given researchers and film crews information such as our stories, which they have changed and published with wrong information.

Sometimes we do not have a strong enough voice. For example, we have been blamed in the newspapers and other media for a decline in the numbers of ngawiya (turtle) and kirbaji (dugong), when we know that other causes are the real problem.

We need powers to stop people, both *Bama* and other people, doing the wrong thing on our Country. For example, we have no powers to stop non-Traditional Owners when we see them fishing in Green Zones inside the Great Barrier Reef Marine Park, or to stop *Bama* cutting up *ngawiya* (turtle) in the Bloomfield River estuary where they are attracting *bilngkumu* (crocodiles); this is against our lore and is making it more dangerous for everybody. We lack Jalunji-Warra Rangers with compliance powers to look after Country properly. It is really important that our Jalunji-Warra Rangers are equipped with relevant training and powers to be able to enforce compliance with all relative legislative requirements and protocols on our *bubu* and *jalun*.

# 7.4 Threat 4 - Jalunji-Warra Culture Losing Strength

Strong Jalunji-Warra culture is needed to keep *Bama*, *bubu* and *jalun* healthy, but our culture has become weaker. Our lore, Traditional knowledge and language are being lost; our cultural activities are declining, and our sacred places are not being respected and looked after.

One of the biggest reasons for our culture losing strength is that many of our *Bama* were taken away from our Country. Many of our *Bama* no longer know our land and sea Country and how to look after it. We have been taken away from Country and mixed up with other *Bama*, and this has led to disagreement about who can speak for Country. Not being able to access *bubu* and look after it has also made it hard for us to hold cultural activities in the right places and also made it hard for us to get material that we need for cultural crafts.

There is a lack of respect now for Elders and Traditional Owners' wishes. For example, other Bama are hunting and fishing on our *jalun* without our permission. Many non-*Bama* working on our Country do not have a good understanding of our culture.

Our language is being lost. The United Nations has classified our Eastern Kuku Yalanji language as severely endangered (Mosely 2010). Many of our children are not learning our language. Some things about our Country and looking after it can be explained much better in Eastern Kuku Yalanji than in English. It is really important that language is brought back into the schools so that our younger generation of *Bama* can learn to speak our language fluently.

Some of our ceremonies are not being practiced anymore. For example, we aren't dancing to celebrate special events in the way our old people did. This part of *Bama* culture needs to be handed down from our Elders who know about our ceremonies through recordings, writings etc. before this information is lost forever when those Elders pass on.

There are not enough Bama educators passing down our Traditional knowledge, and much of it is not being recorded, so when Elders pass away, the knowledge is lost.

### 7.5 Threat 5 – Wrong Development

There has been a lot of bad development that has damaged our Country. Most of this has been on the coastal plains, which have been developed for sugar cane and other farming, houses and tourist resorts. This development has damaged cultural places; for example tourist resorts have been built right over the top of story places.

Wrong development can cause pollution. During the wet season, silt from the Bloomfield Track flows down the creeks and out onto the fringing reefs. The blue waterhole in Tachalbadga Creek just a few metres downstream from the Bloomfield Track is a sacred site. Muddy water from 4WD tyres flows into the waterhole; this changes its colour and damages its cultural value.

We are worried that vehicles, development and clearing the *kurranjis'* (cassowaries') forest are making it very hard for *kurranji* to survive and breed.

### 7.6 Threat 6 – Feral Animals and Weeds

There are a lot of new animals and plants in our Country that don't belong here. *Biki bikis* (feral pigs) dig up young plants, cause soil erosion and pollute and silt up our creeks. Their digging can damage our springs and wells, burial places and other cultural sites. They can also dig up *ngawiya* (turtle) nests on the beaches and eat all of the eggs. On the other hand, hunting *biki biki* provides our *Bama* with cheap *minya* (meat) and enables our men to maintain our hunting skills, especially now that there are less wallabies in some areas. We want to keep some *biki biki* on our *bubu*, but not too many, so that the damage that they do is limited.

Other pest animals include cane toads, which eat and poison our wildlife. Feral cats also kill our small wildlife. Feral bees compete with our native bees, making it hard to get sugarbag (wild honey). The native crown of thorns starfish has greatly increased in number and now eats coral too quickly for our reefs to recover. Parasites and diseases can hurt the plants and animals that belong here. Native frogs have disappeared from our mountain areas, and scientists believe that this is due to a type of fungus that causes the disease chytridiomycosis. Dengue fever is a serious mosquito-borne disease affecting humans. We have recently noticed a disease affecting crabs, causing their shells to soften and melt away; we need to learn more about these diseases so that we can manage them better.

There are now about 125 known weed species on our *bubu*, and about 13 of these have been declared by the Queensland Government, meaning that they are serious pests (see Appendix 4 - Pests and Weeds on Jalunji-Warra *Bubu* and *Jalun*). Most of these are in areas that have been disturbed by farming and other development, as well as along the coastline. Weeds cause problems by spreading over areas so that there is no space left for the native plants that belong there. Pond apple is a very serious pest on some of our *bubu*; around Amos Bay, Baileys Creek and Cape Kimberley it has taken over tidal areas, leaving no space for native plants. Lantana is pushing out native bushes around Weary Bay and parts of the Daintree coast. The danger is that when native plants can disappear, so do the native animals that need these

plants. Weeds can block up Country, making it hard to walk through to hunt and care for *bubu*. Weeds can make it hard for animals to travel through Country too; for example, Singapore daisy growing on beaches can reduce the sandy areas for *ngawiya* to nest. Other weeds block up springs and wells so that animals and people cannot get to them.

There are also many feral animals and weeds that are not on our Country, but could become big problems if they get here. For example, miconia and hiptage are new weeds that have appeared in the Mossman area that have badly damaged tropical rainforests overseas. Feral animals that are already in other parts of Far North Queensland are feral deer and tilapia. Feral rats could eat seabird eggs and chicks if they reached the Hope Islands.

It is really important that appropriate steps be put in place for proper management of all feral weeds and animals on our *bubu* and *jalun*.

### 7.7 Threat 7 – Disrespectful Visitors

In the last few generations, many visitors have come to our Country, especially visiting the Great Barrier Reef and Daintree rainforest. In the 1960s, the Daintree River and Cape Tribulation Road were built, and in 1984 the Bloomfield Track was built through our *bubu*, meaning people could drive from one end of our Country to the other end. From the 1980s, many people began visiting the Reef in the southern part of our *jalun* from Port Douglas.

We are proud of our rainforests, mountains, rivers, waterfalls, beaches, sea and reef and welcome people to visit our Country and behave in a respectful way. We want to be much more involved in tourism on our Country.

However, some visitors do not understand and respect our Country or Jalunji-Warra *Bama* or culture, and cause many problems when they visit. Some visitors do not know that we are the Traditional Owners of the places they are visiting. Many visitors have not been welcomed onto Country by Traditional Owners and Country does not know them. Some visitors go to the wrong places on our Country; these might be places where no one should go, or only men or only women are allowed to go. There are some places visitors should only visit with a Traditional Owner. Other places have lore about what visitors can do there. Visitors going into these places without Traditional Owner knowledge may damage cultural heritage and

place themselves in danger. Some visitors have come to us later and asked us to perform ceremonies to put things right. Trevethan Falls (*Muliku*) is an important Yirrmbal (rainbow serpent) men's story place that should only be visited by male visitors being guided by Traditional Owners. Visitors have died here. The ILUA negotiations failed to protect this area, and many people still visit here in the wrong way.

Visitors need to be careful about what they take from our Country. There are some places where photos should not be taken. There are consequences for visitors, us and our Country when people do not respect the Country. For example, many visitors have taken rocks from the Bouncing Stones near Thornton Beach, and many of them have been sent back to us after bad things happened. Scientists have taken plants and animals from our Country without permission.

Disrespectful visitors have caused erosion and put *Bama* and other beach users in danger by driving 4WDs on our beaches and on the sand dunes behind the beaches. This is a major problem at Weary Bay and at Cow Bay. Other people sail recreational boats in dangerous ways, for example sailing into the Bloomfield River mouth without lights at night, endangering *Bama* fishing there.


Wrong visitation can cause rubbish and pollution. Rubbish has been left in our Country, by local residents as well as visitors, and drifts from other places through our *jalun* and onto our beaches. *Ngawiya* and other animals can be killed by plastic bags, drifting nets and other rubbish. Milky-coloured water on the sheltered western side of Low Isles shows us that boats have let pollutants into the water there. Wrong visitation can pollute places and our creeks when people camp or go to the toilet to close to the creeks. Pollution can affect our foods such as shellfish and make them dangerous to eat.

Some pollution and rubbish comes from passing ships, or drifts on ocean currents into our *jalun* or onto our coast. We are concerned when we see shipping using the inside channel close to our reefs, because an accident could cause major damage to the reef, breaking it and damaging a much larger area if oil is spilled.

Programs have to be put in place to educate people and make them aware of how they should behave when they come to visit our *bubu* and *jalun*.









**Places needing visitor management:** (from left) Restricted Access Areas at Kaway (North Cowie Beach) and Marbaymba (Rattlesnake Point); track to the Blue Pool women's place and Trevethan Creek near the Trevethan Falls men's area.

# 7.8 Threat 8 – Wrong Fishing and Sea Hunting

"I remember how the old people used to cut *minya-ngawiya* (turtle meat). One *ngawiya* could feed 3 camps. Now you see young people take 6 or 7 at a time. They're wasting that *minya-ngawiya*." Lizzie Olbar, Cedar Bay, 10 December 2011

Our lore about fishing and sea hunting looked after fish and other sea animals on our *jalun*. However, some fishing and sea hunting today is not done the right way, and is causing damage to fish, ngawiya and other animals. Some of this wrong fishing is done by other people and some is done by *Bama*.

Sometimes too many fish are taken, especially by commercial fishing with trawlers and netting, but also by recreational fishing. We are concerned that cray diving is reducing crayfish and lobster populations at Low Isles, Cow Bay, Baileys Creek, Cape Tribulation, Hope Island, Pickersgill Reef, Cairns Reef and Endeavour Reef. The Queensland government recently allowed commercial crayfishing in the northern part of our sea Country against our will.

Some fishing and sea hunting is happening in the wrong places, including sacred sites. People have become sick or have died after eating seafood from poison places on our *jalun*.

Some wrong sea hunting is happening because of Threat 4 – *Jalunji-Warra Culture losing Strength*. Too many *ngawiya* are being taken, and there is a lack of respect for *ngawiya* and for the right seasons for sea hunting, which were part of keeping *ngawiya* populations healthy. There are currently no limits on take of *ngawiya*, *kirbaji* or other animals. Other Eastern Kuku Yalanji clans as well as other Bama from elsewhere are hunting on our *jalun* without Jalunji-Warra permission, which is against our lore.

Our *jalun* is also being threatened with the increased numbers of *bilngkumu* (estuarine crocodiles) and Jalunji-Warra Bama want to explore a safe way of managing their numbers through traditional ways.



### 7.9 Threat 9 – Wrong Fire

"Nganjin jilba dunganya duliburr ... Ngalbanga, ngadi-ngadiku bubu bunjal nyiku-nyiku madjabu kanbinkuda, nganjin wukay kari manjil baja jukarmun. (We used to go hunting in the burnt areas ... At Cowie, it used to be open, now it's grown back really thick, we can't get wukay (yam) on the beachfront there anymore, because of the rainforest.)" Alma Kerry, Wujal Wujal, 13 November 1995; translated by Adelaide Baird.

Today, our *bubu* is mostly rainforest. Before the *waybalas* arrived, we had more areas of open forest with grass, so that wallabies and other *minya* (meat animals) had food. We have not burned as much in recent generations, because we have been taken from Country, or not allowed to burn. A lot of our *bubu* now has thicker forest, or has changed from open forest to rainforest, which has meant there are less places for some plants and animals to live. Some of the open forest on the hills behind Kangkiji has become rainforest, and there are less wallabies living there now. In some places it is now hard for us to walk through the forest. There are still areas of open forest, such as the cycad patch behind *Mangkalba* (Cedar Bay), that will be taken over by rainforest if they are not burned.

Wrong burning practices are sometimes being used when Country is burned, for example during the wrong season, which can damage some plants and animals or promote weeds.

### 7.10 Threat 10 – Climate Change

Climate change could have some big effects on our Country. Scientists believe that the air and sea temperatures will become warmer, there will be more floods, cyclones and droughts, and the sea level could rise.


Hotter air temperatures could cause some animals and plants to disappear. Some of the plants and animals on our Country only live on the high mountains, especially Thornton Peak, where it is cooler than the surrounding areas, and might not survive if these areas become warmer. Our seasonal calendars show how different things happen at certain times, for example, turtle eggs are ready to gather when the flame tree flowers and the first storms happen. Climate change might break some of these connections. For example, pollinating insects might hatch too early, be fore the flowers of their host plants are open, which might threaten the insects and the plants.

Warmer *jalun* might also cause major problems. Coral bleaching might kill parts of our reefs. *Ngawiya* populations could be affected, because more females are born when the water temperature is higher.

Rising sea levels would cause many changes. Existing mangrove areas could be covered by the sea, and existing coastal freshwater swamps could be taken over by mangroves. Higher king tides could cause more erosion. Sandy beaches could be washed away or covered by the water, meaning less nesting areas for *ngawiya*. Living areas like the hut at Banabila are already being washed away by king tides. More cyclones, floods and droughts could also cause problems; for example cyclones can destroy seagrass beds, which are important food areas for *kirrbaji* (dugong). The reef is coming closer to the coast in the Plantation Creek and Kankiji areas, and the beach is becoming smaller.

There could be many other effects from climate change that we do not understand yet.









**Some threats to Jalunji-Warra Country:** Erosion at Weary Bay, pond apple near the Daintree River mouth (MangroveWatch Australia), feral pig in the Daintree (Andrew Bengsen), crown of thorns starfish (Jon Hanson)

# 8

# Jalunji-Warra Bubu and Jalun - Our Strategies and Actions

We want to look after our values, and stop the threats to them. We put our values and threats together in Table 1 below to show the biggest threats to different values and help us decide on the best strategies and actions.

OUR VALUES THREATS	Lore	Traditional Knowledge		Language	Sacred Sites	Bubu	Water- ways	Coast-line	Jalun & Reef	Islands
Not being on Country	HIGH	HIGH	HIGH	HIGH	HIGH	HIGH	HIGH	HIGH	MEDIUM	MEDIUM
No funding for rangers	MEDIUM	HIGH	MEDIUM	MEDIUM	HIGH	HIGH	HIGH	HIGH	HIGH	HIGH
Lack of power	HIGH	HIGH	HIGH	HIGH	HIGH	HIGH	HIGH	HIGH	HIGH	HIGH
Culture losing strength	HIGH	HIGH	HIGH	HIGH	HIGH	MEDIUM	MEDIUM	MEDIUM	HIGH	MEDIUM
Wrong development	LOW	LOW	MEDIUM	LOW	HIGH	HIGH	HIGH	HIGH	HIGH	LOW
Feral animals and weeds	LOW	MEDIUM	LOW	LOW	HIGH	HIGH	HIGH	HIGH	LOW	MEDIUM
Disrespectful visitors	MEDIUM	LOW	MEDIUM	LOW	HIGH	MEDIUM	MEDIUM	HIGH	HIGH	MEDIUM
Wrong fishing & sea hunting	MEDIUM	MEDIUM	MEDIUM	LOW	HIGH	LOW	MEDIUM	MEDIUM	HIGH	MEDIUM
Wrong fire	MEDIUM	LOW	MEDIUM	LOW	HIGH	HIGH	MEDIUM	LOW	LOW	MEDIUM
Climate change	MEDIUM	HIGH	MEDIUM	LOW	HIGH	HIGH	HIGH	HIGH	HIGH	HIGH
OVERALL HEALTH OF VALUE	LOW	LOW	LOW	LOW	MEDIUM	MEDIUM	MEDIUM	MEDIUM	MEDIUM	HIGH



Eastern Kuku Yalanji Bubu and Jalun Indigenous Protected Area (IPA)

Some things are serious threats to all or most of our values, so we need strategies to deal with them so we can protect and look after all of our

values. Picture 2 shows the links between these threats and our IPA strategies.

Value	Threat	Strategy		
All	Not being on Country	Return to live on Bubu Strategy		
All	No funding for rangers	Ranger Funding and Training Strategy		
All	Lack of power	Stakeholder Engagement Strategy		
All (except Language)	Disrespectful visitors	Visitor Management and Public Education Strategy		
All	Jalunji-Warra culture losing strength	Cultural Management Strategy		
All	All	Keeping Watch over Country Strategy		

**Picture 2:** Links between Jalunji-Warra Values, General Threats and Strategies

Other things are threats to only one or a few values, and so our strategies to deal with them will also help us target specific values, for example:

Value	Threat	Strategy		
Plants, animals and their habitats (threatened plants and animals in all habitats)	Feral animals and weeds, wrong fishing and sea hunting, climate change	Threatened Species Strategy		
Plants, animals and their habitats (all habitats)	Feral animals and weeds	Pest and Weed Strategy		
Our jalun and reef, our islands	Wrong development, climate change, disrespectful visitors	Healthy Reef and Islands Strategy		
Our Bubu	Wrong fire	Fire Strategy		
Our waterways, our jalun and reef	Wrong fishing and sea hunting	Fishing and Sea Hunting Strategy		
Our coastline	Disrespectful visitors (causing erosion), climate change (causing sea level rise and erosion	Coastal Erosion Strategy		

**Picture 3:** Links between Jalunji-Warra Values, Specific Threats and Strategies

We set out our strategies below. We list our actions with timeframes under each strategy. To carry out many of these actions we will need Jalunji-Warra rangers, so achieving many actions in the timeframes below will depend on how soon we can achieve Action 3.1 below – *getting secure funding to set up our ranger service*.

We have put our priority actions for the first year of our IPA (2012-2013) in bold in the strategy tables below.

Each of our strategies also has indicators that show us how well we are achieving our actions (also see Keeping Watch over Jalunji-Warra *Bubu* and *Jalun* section below).

### 8.1 Strategy 1 - Return to Live on Bubu Strategy

"All we need now is our *bubu* back, to look after what our Elders have left us – our *bubu*, *jalun*, lore, culture and language." Adelaide Baird, Weary Bay, 12 December 2011

Many of our *Bama* now live and work away from Jalunji-Warra Country. Many of our families want to return permanently to live on Country. Others want to be able to return for part of the time, for example camping on Country during school holidays or building small *bayans* to live in on weekends.

The main place for Bama to return to live on Jalunji-Warra Country is the Pink Zone *bubu*. Even though we are not including it in our IPA, it is important that we talk about the *Return to Live on Bubu* Strategy in this plan, because the rest of our strategies depend on Jalunji-Warra *Bama* being on Country to be able to look after it.

Return to Live on Bubu - Actions	Timeframe	Indicators
Action 1.1 - Finish Pink Zone Community Development Plans for Pink Zone blocks in the World Heritage Area at Kaba Kada (Cow Bay) and Muliku (Trevethan)	2012-2013 (Kaba Kada (Cow Bay) and Muliku (Trevethan) CDPs)	<ul> <li>Number of bayans built on Country</li> <li>Number of our Bama living back on Country</li> </ul>
<ul> <li>Action 1.2 - Reduce planning red tape for us to move back onto Country through:</li> <li>Agreeing Activity Guidelines with WTMA for development on our Pink Zone bubu inside the World Heritage Area</li> <li>Working with Cairns Regional and Cook Shire Councils and the Queensland Government to make housing in our Pink Zone "self-assessable" in the Cook and Cairns Planning Schemes</li> </ul>	<ul> <li>2012-2013 (agreeing Activity Guidelines)</li> <li>2012-2014 (Period of review of Cook Shire and Cairns Regional Council Planning Schemes)</li> </ul>	
Action 1.3 - Work with partners to develop low-cost housing and sustainable infrastructure.	Ongoing from 2012	
Action 1.4 - Work with Councils to open, fix and reopen roads into parts of our Pink Zone, for example the road past Georges Yard towards Kangkiji.	Ongoing from 2012	

### 8.2 Strategy 2 - Economic Development Strategy

This is connected to the Return to Live on *Bubu* Strategy, because to live permanently and securely back on our *bubu* and have the resources to

look after it we need to be economically sustainable – this means having permanent jobs or businesses.

#### Economic Development Strategy - Actions

Action 2.1 - Develop cultural tourism opportunities. We need to have our working as Bama as tour guides and other jobs in tourism on our Country, and to research opportunities for us to set up tour companies and other tourism businesses.

Action 2.2 – Obtaining fees for services on our Country. For example, we need to be more involved in welcoming visitors to our Country, accompanying scientists and other people working on our Country and be paid for providing expert cultural advice.

Action 2.3 - Investigating opportunities to use the natural and cultural resources on our Country for economic sustainability. Our Country may offer many opportunities that have not been looked into yet, for example crocodile farms near our estuaries or wind farms along windy sections of our coastline.

#### Timeframe

#### Ongoing from 2012

#### Indicators

- Number of Jalunji-Warra working in tourism and Jalunji-Warra tourism businesses established on Country
- Income through welcomes to Country, accompanying scientists and others working on Country

# 8.3 Strategy 3 - Ranger Training and Funding Strategy

"Let's get the rangers going first." Laurel Doughboy, Banabila, 2011

To look after Country properly today we need *Bama* who work fulltime as land and sea rangers. Our Jalunji-Warra rangers need to be properly trained and properly paid for their work. They will need proper equipment. They will need full compliance powers.

Most of the strategies and actions in Strategies 4 to 13 below will not work without rangers, who will do a lot of the work. The rangers will work under

the guidance of Elders to do many jobs, such as working to bring back Traditional fire management on country. They will undertake weed and feral animal control, working with our stakeholders like Terrain and Cape York NRM and QPWS. They will close off areas that need to be rested and undertake rehabilitation and replanting of areas that have been damaged by erosion. They will monitor our native animal species and fishing and hunting, to make sure people, both Bama and others, do not damage our *jalun* and *bubu*. They will undertake cultural heritage surveys.

Indigenous	Fastern
Ron	MAN
tected	Meles
Area	DUDU
	Mer pue
	Z

Ranger Training and Funding Strategy - Actions	Timeframe	Indicators
Action 3.1 - Get secure funding to set up a ranger service. We understand that it is difficult to get ranger funding; we will develop a funding plan targeting government and non-government funds for our ranger service, including applying for Working on Country funding in 2013 and working with our partners to establish joint project-funded ranger teams (see Strategy 4). At first we might need to have Jalunji-Warra rangers working as part of an Eastern Kuku Yalanji ranger service, but eventually we want to have a Jalunji-Warra clan-based land and sea ranger service.	2012-13	Ranger service funding secured
Action 3.2 - Employ a ranger coordinator to set up the ranger service.	2013-17 (subject to Action 3.1 above)	Ranger coordinator employed
Action 3.3 - Carry out an audit of the existing ranger skills and training that Jalunji-Warra Bama already have. Many of our people have already done some ranger training, and many have strong experience and skills in looking after Country. The audit will show us what our training priorities are.	2013 (or as soon as ranger coordinator is engaged)	Ranger skills and training audit completed
Action 3.4 - Work with Tropical North Queensland Institute of TAFE to give our Bama the ranger training they need. TAFE Conservation and Land Management Certificates include plant and animal identification, revegetation, pest and weed control including ACDC chemical spraying licence, revegetation, plant propagation, first aid and OHS, computer, GPS and mapping skills.	2013-17	Ranger training continuing
Action 3.5 - Have our rangers fully accredited as conservation officers with full compliance powers under the Nature Conservation Act. QPWS agreed as part of the ILUAs in 2007 that it would train and appoint Eastern Kuku Yalanji people as conservation officers, but this has not happened yet. It is important that we make this happen so that our rangers can manage visitors properly on our <i>jalun</i> and <i>bubu</i> .	2013-17	Number of Jalunji-Warra rangers fully accredited and operating with compliance powers
Action 3.6 - Have our rangers trained in emergency services and disaster management. It is important that our rangers can keep people safe and work to clean up after disasters like cyclones on our own Country and to help other people with disasters on their Country.	2013-17	Number of Jalunji-Warra rangers trained in emergency services and disaster management
Action 3.7 – Explore opportunities for employing our Bama as rangers as the Commonwealth Development Employment Projects (CDEP) is rolled into the Remote Jobs and Communities Program from 1 July 2013.	2012-13	Number of Jalunji-Warra employed as rangers through CDEP and RJCP programs.

### 8.4 Strategy 4 – Partner Engagement Strategy

"We want to get the *bubu* back, we want to be the boss, we want to be the governor of our national parks on our Country" Adelaide Baird, Cowie 1996 in Hill et al 2004.

"I want to work with these fellas (QPWS, Cairns Regional Council and Terrain NRM) on my Country now" David Solomon, Cow Bay, 2011.

There are many different people and organisations involved in working on or managing our Country. We call these groups "stakeholders", because at the moment they have an interest or "stake" in our Country; this is different to our Traditional ownership, which is permanent and cannot be sold or given away. Many stakeholders are involved in making decisions on our Country, earning a living from it or managing it, so it is important for us to work well together with stakeholders for the future benefit to our Country, *Bama* and other people.

We want *stakeholders* working on our Country to become *partners* with us in our IPA. This is especially important for our Jalunji-Warra part of the Eastern Kuku Yalanji IPA, because unlike some other Eastern Yalanji groups, we do not have large areas of Aboriginal freehold land to manage. Most of our IPA is to be co-managed with our partners. We list our actions below, but many of the specific actions in other strategies also rely on us working together with partners.

#### Strategy - Objectives

Action 4.1 – Work with our operational partners such as local Councils, QPWS and Regional NRM bodies (see Picture 1) to set up joint project-funded ranger work teams. Some grants are only available to certain types of organisations; for example Jabalbina is able to obtain cultural heritage grants, while Councils and QPWS can obtain National Disaster Relief and Recovery Arrangements (NDRRA) funding. We are already working with Cairns Regional Council, Terrain NRM and QPWS to implement our Kaba Kaba (Cow Bay) Beach Protection Reserve Land Management Plan, and with Cook Shire Council, Terrain NRM and Cape York NRM to implement land management plans at Weary Bay. We want to build on this work with our partners to develop a full-time team of Bama rangers who can undertake works funded by various grants on our Country.

Timeframe

**Indicators** 

2012-2013

Joint project-funded team operating

#### Action 4.2 – Agree protocols for:

- commercial activities on Country, for example tour companies or fishing trawlers
- intellectual property rights when people take our information, for example our Traditional knowledge about bush medicine plants that could be useful for medical researchers
- scientific research, including an agreement that scientists will need to be welcomed to Country before their research, be accompanied by Traditional Owners during research and make their research findings available to us after their research.

Ongoing from 2012 (Traditional Owners to agree protocols during 2012-2013 to take to stakeholders)

- Protocols agreed for commercial activities, intellectual property rights and scientific research.
- Proportion of scientific researchers who work with Bama when undertaking research on our Country

Strategy - Objectives Timeframe Indicators

Action 4.3 - Get more Jalunji-Warra Bama into top-level committees making decisions over our bubu and jalun, such as local government and boards for organisations such as WTMA and Regional NRM bodies.

Ongoing from 2012

Number of Jalunji-Warra on committees

- Action 4.4 Get more control over our Country, including:
- lobbying to make sure Hope Islands National Park passes to Aboriginal ownership and joint management under the *Cape York Peninsula Heritage Act 2007* (CYPHA) as soon as possible
- lobbying for Aboriginal ownership and joint management also for Ngalba Bulal and Daintree National Parks under CYPHA, which offers a stronger role in decision-making and management for Traditional Owners than the current Eastern Kuku Yalanji ILUA deal.
- 2015 (Hope Islands National Park transfer to CYPHA)
- 2017 (Daintree, Ngalba Bulal and Black Mountain NPs transfer to CYPHA)
- Hope Islands NP transfers to Aboriginal ownership and joint management under CYPHA
- Daintree, Ngalba Bulal and Black Mountain NPs transfer to Aboriginal ownership and joint management under CYPHA







**Working with our partners on Country:** Traditional Owners with QPWS, Terrain NRM and Cairns Regional Council staff near a revegetation site at Kaba Kada (left); Traditional Owners, Cook Shire Council and Terrain NRM representatives reviewing the Weary Bay Beach Protection Reserve management plan (centre); the Cycad Patch at Cedar Bay – an area being burned by Traditional Owners and QPWS to protect it from rainforest invasion.

### 8.5 Strategy 5 – Visitor Management and Public Education Strategy

To properly look after visitors, as well as the non-Jalunji-Warra people living and working on our Country, we need to let people know about our Country

and how to respect it. There needs to be a lot more information about us and our Country available for everyone who comes to our Country.

Visitor Management and Public Information Strategy – Actions

Action 5.1 – Put signs on Country telling visitors about respecting Jalunji-Warra Bama and Country. There are some signs on Daintree National Park with this information; we need more signs in other areas, especially on popular coastal reserves like Banabila (Bloomfield River Mouth) and Kaba Kada (Cow Bay) beach protection reserves. Having information in Eastern Yalanji as well as in English will help people understand that this is our Country (and also help our Bama learn and remember language). At some sacred places, there are signs letting visitors know not to enter, for example along the Bloomfield Track at Ngalbanga (Cowie Beach). We need signs at other places, like Blue Pool on Cooper Creek and the men's area at Kaba Kada (Cow Bay). In some places we need gates to stop visitors going to places.

Action 5.2 – Put information on the Internet and brochures telling visitors about respecting Jalunji-Warra Bama and Country. Daintree and Ngalba Bulal national parks have websites and/or brochures with this information. We need to place more visitor information about other places on the Internet. For example, the Jabalbina website could have visitor information about respecting and looking after popular reserves like Kaba Kada (Cow Bay), Blue Pool, Banabila (Bloomfield River Mouth) and Weary Bay.

Action 5.3 – "Rename" places with their original Bama names. We know the original names for places on our Country, which we have used for thousands of years. Most places now have official government names given by waybala explorers and settlers. We would like to have their original names recognised again by becoming officially registered and placed on signs and other information alongside the waybala names.

Timeframe

- 2012-2013 (signs at Kaba Kada (Cow Bay), Banabila (Bloomfield Mouth) and Weary Bay Beach Protection Reserves and Blue Pool)
- 2013-2017 (signs and gates (at Blue Pool and where required elsewhere) for all visitor areas on our Country)

Indicators

- Signs erected
- Number of visitors using our Country and visitor impacts

Ongoing from 2013

Jabalbina website and brochures developed with visitor information and maintained/updated as required

Ongoing from 2013

Number of places officially "renamed" with original Bama names

Action 5.4 – Develop cross-cultural training for non-Traditional Owners working on Jalunji-Warra Land and Sea Country. People working on Jalunji-Warra Country have more contact with our Bama and Country are need to know more than short-term visitors about how to respect and	nd
care for our culture and Country. We would like to set up and run these	
courses ourselves through our ranger service with Elders' involvement, and encourage government and other employers to have all of their state working on our Country participate in them. We would also offer them other people, such as residents living on our Country or frequent visitors	to
Action F.F. Davolan schools program to advisate wider community abo	

Visitor Management and Public Information Strategy – Actions

Action 5.5 – Develop schools program to educate wider community about Bama culture. We will work with schools in our local area to develop a cross-cultural schools program especially for schoolchildren.

Action 5.6 – Development visitor infrastructure where needed. In some places we might need to put in rubbish bins (when we have rangers to empty them), fences or walking tracks to stop erosion or toilets to stop pollution. We need to think carefully before developing visitor infrastructure because it will need ongoing maintenance.

		_			
Ηι	m	et	rai	m	9

Indicators

Ongoing from 2013

Cross-cultural training courses started

Ongoing from 2013

Schools program started

• 2013-2017 (development)

Ongoing (maintenance)

Visitor infrastructure developed







**Rehabilitation work at Kaba Kada (Cow Bay):** David Solomon marking the edges of a men's place (left); Reginald Brim, Jason Solomon and Shane Solomon installing bollards (centre); Jason Solomon spraying Singapore daisy.

### 8.6 Strategy 6 – Cultural Management Strategy

"I've got all the stories now. I've got to write them down for our young people." Lizzie Olbar, Jajikal, 23 August 2011

Our Bama passed down cultural information directly from older to younger

people through daily life on Country, involving younger Bama in Traditional management and through stories. Threats to our culture and knowledge mean we need to record this information to keep it safe for our future generations to use.

### Cultural Management Strategy - Actions

Action 6.1 – Collect and manage cultural heritage data. This will involve training our rangers to record information and developing a cultural information management system. We will work with other Yalanji clans to set up an Eastern Kuku Yalanji Cultural Information Management System (EKYCIMS). This is a secure computer system with storage online so information cannot be stolen or lost in a fire or cyclone. It can have different levels of access for different people using passwords, for example:

- public information that can be searched on the Internet
- information for all Eastern Kuku Yalanji Bama
- information available for all Jalunji-Warra clan Bama
- information put in by a Jalunji-Warra family just for their own family.

Action 6.2 - Return of artefacts to Country. Not all cultural heritage can be kept electronically. Some of our artefacts have been taken and are stored in museums or privately. We will work to have important artefacts returned to us to look after on Country.

### Timeframe

- 2013-2017 (collection)
- Ongoing (management)

### Indicators

Eastern Kuku Yalanji Cultural Information Management System operating

### Ongoing

- Number of artefacts located that should be returned to Country
- Number of artefacts returned to Country







Maintaining cultural knowledge: Jajikal women, Ina Shipton, Lizzie Olbar and Marie Creek passing on cultural knowledge at Mangkalba (Cedar Bay)

Indiger	Easter
ous Protec	N KUKU Yali
tected Area	anji Kubu
	and Jalun

Cultural Management Strategy – Actions	Timeframe	Indicators
Action 6.3 - Survey Jalunji-Warra significant sites, including Sea Country sites. This is a job for our rangers working under the guidance of our Elders. Locations, photos and stories can be safely stored on our Cultural Information Management System.	2013-2017	Jalunji-Warra cultural site survey undertaken throughout Jalunji-Warra bubu and jalun
Action 6.4 - Protect burial places. Some burial places can be damaged by pigs and other animals and need to be fenced by our rangers. Some are on private property, so we will build good relationships with the landowners for them to agree to let us come in and look after burial places.	Ongoing from 2013	<ul> <li>Regular monitoring of cultural sites started</li> <li>Number of springs and wells cleaned and being maintained</li> <li>Sacred sites protected, including</li> </ul>
Action 6.5 - Look after springs and wells. We want to get our rangers involved in cleaning and weeding springs and wells. Some might need to be fenced to keep pigs and other animals out. Some springs and wells are also on private property, for example the old well next to Banabila Road, so we will build relationships with landholders for them to agree for Bama to get water and manage springs and wells on this land.	Ongoing from 2013	causeway construction at Tachalbadga Creek and cultural heritage plan developed for Trevethan Falls
Action 6.6 - Protect other sacred sites. Some of these might need to be fenced or other works. For example, we need to work with our partners to have a causeway built across Tachalbadga Creek on the Bloomfield Track to stop the mud from 4WD tyres flowing into the blue waterhole just downstream of the road. In some cases we will need to negotiate, for example to stop visitor access to Trevethan Falls that is contrary to our lore.	2013-2017 / ongoing	
Action 6.7 - Run cultural camps for Bama on Country. Cultural camps will include Traditional hunting, gathering and land management, and teach our Bama about preparing bush foods and bush medicines.	Ongoing from 2013	Cultural camp held
Action 6.8 - Hold language workshops and language classes, working with other Eastern Kuku Yalanji Bama, to keep our Eastern Kuku Yalanji language alive.	Ongoing from 2013	Language classes started
Action 6.9 – Develop a system to monitor the internet. We will contact people who have placed culturally inappropriate photos or information and ask them to remove it.	Ongoing from 2013	System developed to monitor internet for culturall-inappropriate information.

### 8.7 Strategy 7 - Pest and Weed Strategy

Our rangers will develop and implement a pest and weed management plan for Jalunji-Warra Country under the guidance of our Elders. As part of the ILUAs, we agreed that we will prepare a feral animal and weed management plan for national park areas with QPWS. We will work with QPWS and our other partners to develop a feral animal and weed management plan for all of our Country. Our rangers will work to implement the plan.

Pest and Weed Strategy - Actions	Timeframe	Indicators
Action 7.1 – Developing and implementing pest and weed management plan and database, including requesting existing pest and weed information from our partners, for example Cairns Regional Council weed mapping.	2013-2017 and ongoing implementation	Pest and weed management plan developed, including pest and weed database
Action 7.2 - Carrying out weed surveys of coastal reserves, Aboriginal freehold land and other areas where there have not been recent weed surveys	2012-2017 and ongoing	<ul> <li>Regular weed surveys established</li> <li>Number of new weeds and pests identified</li> </ul>
Action 7.3 - Starting priority pond apple management on coastal reserves (especially the Baileys Creek Cultural and Environmental Reserve) that are under Jabalbina trusteeship in partnership with QPWS, regional NRM bodies and local government	2012-2013	<ul> <li>Pond apple control commenced</li> <li>Area of pond apple core infestation and outliers controlled</li> </ul>
Action 7.4 - Clearing weeds from springs, wells and waterways	2013-2017	Number of springs, wells and waterways where weed control commenced
Action 7.5 - Extending existing feral pig management with partners on Jalunji-Warra Country, focussing on coastal reserves. This includes managing pig numbers through hunting, not just destroying pigs and wasting the minya (meat)	2012-2017	<ul> <li>Rangers involved in pig management with partners</li> <li>Numbers of pigs taken</li> <li>Extent of ongoing pig damage</li> </ul>
Action 7.6 - Take necessary actions to protect ngawiya (turtle) nest sites from feral pigs.	2013-2017 and ongoing	<ul><li>Ngawiya nest monitoring started</li><li>Amount of feral pig damage to ngawiya nesting</li></ul>

### 8.8 Strategy 8 – Fishing and Sea Hunting Strategy

"Respect *ngawiya*; instead of putting four or five on the boat, just take one". Banabila Traditional Owners, Kangkiji, December 2011.

We need to take control of sea hunting in our *jalun* again. Along with other Eastern Kuku Yalanji clans, we have talked about agreeing a Traditional

Use of Marine Resources Agreement (TUMRA), working with GBRMPA and the Queensland Government. A TUMRA can include agreement between Traditional Owners about how many ngawiya (turtle) and kirbaji (dugong) we will take. We will keep working towards a Sea Country Plan, and make a decision on whether it will include a TUMRA.

### Strategy - Objectives

### Action 8.1 - Agree Sea Country Plan, with:

- a Bama name: Jalun Kujinka Nganjinanga Dandiku
- a decision on proceeding with a TUMRA over Jalunji-Warra jalun
- Traditional Owner I.D. cards for sea hunting
- Traditional protocols for cutting up *minya* (meat) and disposing of *ngawiya* (turtle) shells and other animal parts. It will identify areas for cutting up minya away from the public and away from rivers and other fishing areas where it is attracting *bilngkumu* (estuarine crocodiles) which are a danger to people
- a *ngawiya* rescue management plan, including getting wider community involved in monitoring turtles
- a bilngkumu management plan to manage danger to Bama and ngawiya. We will agree this plan with QPWS. As part of this plan, we will look into commercial opportunities for us, like selling bilngkumu eggs to crocodile farms
- Signs for areas where Traditional Owners agree there is no fishing or hunting, e.g. Cooper Creek mouth.
- Provision for community meetings for explaining sea hunting lore with all Yalanji clans
- A management group with 2 representatives from different Jalunji families; people who want to hunt will come and ask the group
- Jalunji rangers with adequate resources (e.g. boats) and compliance powers will make sure people follow lore.

### Timeframe

2012-2013

### Indicators

### Jalun Kujinka Nganjinanga Dandiku Sea Country plan agreed, including decision on whether to proceed with a TUMRA.

Strategy - Objectives Timeframe Indicators

Action 8.2 – implement Jalun Kujinka Nganjinanga Dandiku Sea Country Plan.

2013-2017 and ongoing

Sea Country Plan operating, including:

- TUMRA if decision is made to proceed with TUMRA
- adequately-resourced rangers operating with full compliance powers
- number of signs for no-hunting/ fishing areas
- ngawiya and bilngkumu monitoring:
  - number of ngawiya nesting, ngawiya movement (satellite tracking)
  - number and location of bilngkumu and bilngkuku nests







Jalunji-Warra on Country: Sea Country planning (left), sharpening a spear (centre) and Adelaide Baird gathers Kanga vine to calm a storm at Kangkiji (right)

### 8.9 Strategy 9 – Fire Strategy







**Preparing mayi at Kangkiji:** Stanton Walker spearing dalmbal (shovelnose ray), Robert Walker preparing the cooking fire and Linda Walker cooking damper

We need to take control again of managing our Country with fire again. As part of the ILUAs, we agreed to prepare a fire management plan in partnership with QPWS. Our rangers will work on developing and implementing the fire management plan for our Country under the guidance of the Elders.

Fire Strategy - Actions	Timeframe	Indicators
Action 9.1 - Starting Traditional burning again on Country over which we have native title, ownership and/or sole trusteeship, for example burning off to give wallabies green feed and to open up areas that are hard to walk through.	2013-2017	<ul><li>Traditional burning activity</li><li>Burnt area and changes to vegetation</li></ul>
Action 9.2 - Our rangers being trained in waybala fire management and fire safety and properly equipped	2013-2017	Number of rangers with fire training
Action 9.3 - Continuing to burn the cycad patch at Mangkalba (Cedar Bay) and the grassland patches on Yibuy Karrbaja (Snapper Island) to make sure they are not taken over by rainforest.	Ongoing from 2012	Size of Mangkalba cycad patch and Yibuy Karrbaja grassland patches
Action 9.4 - Look for other opportunities to reintroduce Traditional fire management over other tenures on Jalunji-Warra Country.	Ongoing from 2013	<ul><li>Traditional burning activity</li><li>Burnt area and changes to vegetation</li></ul>
Action 9.5 – agree fire management plan with QPWS for national parks on our bubu	2016 (ILUA requirement)	Plan agreed and being implemented with QPWS







### 8.10 Strategy 10 – Threatened Species Strategy

"All the animals there – the *ngawiya*, *kirbaji*, *yawu*; they've got their own story for themselves," Lizzie Olbar, *Mangkalba* (Cedar Bay), 10 December 2011

We need to be involved again looking after the animals on plants that were healthy on our Country under our Traditional management, but are now threatened and could go extinct. We talk about ngawiya (turtle) as part of the Fishing and Sea Hunting Strategy above. Other threatened species are *kurranji* (cassowary) and cling gobies, and there may be threatened plants and animals, such as the armoured mistfrog on *Wundu* (Thornton Peak), which we share with other Eastern Yalanji clans.

Threatened Species Strategy - Actions	Timeframe	Indicators
<ul> <li>Action 10.1 – Protect kurranji (cassowaries) – we will work with regional NRM bodies and non-profit organisations to:</li> <li>plant and look after wildlife corridors for southern cassowaries and other species in cleared parts of Jalunji-Warra Country (especially the Daintree coast)</li> <li>make sure that all fencing we use is kurranji-friendly</li> <li>monitor kurranji and respond to threats to Kurranji.</li> </ul>	2013-2017 and ongoing	<ul> <li>Areas of corridor replanted</li> <li>Number of cassowaries surveyed</li> </ul>
Action 10.2 – Protect cling gobies – we will work again with scientists who are researching species of cling gobies (Stiphodon spp.) that have been found only in Wet Tropics coastal creeks. We will respond to threats, for example working to stop people swimming in creeks where this might harm cling gobies.	2012-2017 and ongoing	Numbers of cling gobies surveyed
Action 10.3 – Protect other species – we will work with scientists who are monitoring and researching many different animals and plants on our Country and respond to threats to other species. We will support a proposal by QPWS to close the summit of <i>Wundu</i> (Thornton Peak) if it is found that visiting this area is damaging rare mountain plants or animals such as the armoured mistfrog.	2012-2017 and ongoing	Numbers of cling gobies surveyed

# Indigenous Protected Area (IPA)

### 8.11 Strategy 11 – Healthy reef and islands strategy

We need to be involved again in looking after our reef and islands and all their animals and plants, which were healthy under our Traditional

management. We need to work with other groups to reduce threats to our reef from pollution and rubbish.

Healthy Reef and Islands Strategy - Actions	Timeframe	Indicators
Action 11.1 - Make sure Jalunji-Warra rangers have access to boats and coxswain training to manage jalun and island areas.	2013-2017	<ul> <li>Ownership or access to boat(s)</li> <li>Number of Jalunji-Warra rangers with coxswain training</li> <li>Jalunji-Warra rangers involved in patrolling and monitoring health of jalun ecosystems, such as coral and seagrass beds</li> </ul>
Action 11.2 - Work with other groups to lobby governments to stop shipping using the inside channel.	Ongoing	Number of ships using inside channel
Action 11.3 - Work with boat operators at Low Isles to stop waste being dumped at Low Isles.	Ongoing	Water quality, including in Low Isles lagoon and waterways
Action 11.4 - Lobby for toilets at Emmagen Creek, Kaway and Woobadda Creek.	Ongoing	Toilets constructed along Bloomfield Track
Action 11.5 - Lobby for causeways across creeks on the Bloomfield Track to stop mud washing down the creeks onto the reef and affecting seaweed.	Ongoing	<ul> <li>Causeways constructed along Bloomfield Track</li> <li>Seagrass bed cover, number of different seagrass types and health</li> <li>Coral cover, number of different types and health</li> </ul>
Action 11.6 - Educate people not to litter on our land and sea Country	Ongoing	Amount of litter on Country







### 8.12 Strategy 12 - Coastal Erosion Strategy

We need to work to stop coastal erosion caused by people in areas like Cow Bay and Weary Bay.

Coastal Erosion Strategy - Actions

Action 12.1 - Stop 4WDs driving on beaches and dunes. We will implement our existing Cow Bay, Banabila (Bloomfield Mouth) and Weary Bay Beach Protection Reserve management plans, including closing vehicle tracks and camping areas on the dunes. We will work with local councils and the Queensland Government to stop vehicles using beaches (part of the Great Barrier Reef Coast Marine Park) to get to dune areas where they cause erosion.

Action 12.2 - Rehabilitate and replant areas that have been damaged by erosion in partnership with community groups, QPWS, local councils and NRM bodies

### Timeframe

- 2012-13 (close tracks and camping areas at Cow Bay, Banabila and Weary Bay Beach Protection Reserves)
- Ongoing from 2012 (working with partners to stop 4WDs driving on beaches)

### Indicators

- Tracks closed by boulders or other methods
- Number of 4WDs on dunes and beaches and levels of damage

- Area of replanting
- Survival and growth rates of replantings









**Jalanji-Warra on Country:** (from left) David Solomon and Andrew John Solomon near a mens' area at Kaba Kada (Cow Bay), Jajikal Traditional Owners fishing at the Bloomfield Mouth (centre), Allan Baird talking about the old camps at Banabila, Muka Muka Traditional Owners Ian Woibo and Thea Bowen planning for bubu near Bald Hill at the northern edge of the Eastern Yalanji IPA.



### 8.13 Strategy 13 – Climate Change Strategy

Climate change is outside of our control, and many of its future impacts are uncertain. Detecting the impact of climate change early will allow us to change how we care for Country to reduce the impact of climate change. We know the proper seasons for plant and animal activity on our Country,

such as flowering, seeding, breeding and nesting. We need to record this information so that we and future generations can see how climate change is affecting Country.

Climate Change Strategy - Action	Timeframe	Indicators
Action 13.1 - Develop a seasonal cultural calendar for Jalunji-Warra Country, including timing of plant flowering and animal movements.  Monitor these indicators on the seasonal calendar to see if they are being changed by climate change.	2013-2017	Seasonal calendar developed and being used in regular monitoring of our Country to detect climate change



### 9 Keeping Watch over Jalunji-Warra Bubu and Jalun

Keeping watch over, or monitoring, our Country is very important. It is part of all our strategies, as it will show us whether our strategies are working and will help us identify new threats. The tables above show the indicators that we have identified for different actions in all of our strategies. Many of these

indicators will need to be monitored by our Jalunji-Warra rangers, and the success of our IPA will depend on our rangers being able to keep watch over *Jalunji-Warra bubu* and *jalun*.









Bloomfield, T., Friday, R., Roberts, B., Sykes, H., Sykes, D., Walker, J., Jajikal Residents, Herschberger, D, Herschberger, R. (1986), *Kuku-Yalanji* Dictionary, Summer Institute of Linguistics, Darwin.

Cape York Land Council and Queensland Government (2007), Ngana Bama Wawurr-wawurru kuda bubuku juma dajilda - Eastern Kuku Yalanji and the State of Queensland ILUAs Celebration Booklet, Queensland Government, Brisbane.

DERM (2011), Hope Islands National Park Draft Management Plan, Queensland Government, Brisbane.

DERM 2012, Wildlife Online. Retrieved 18/3/2012 from <a href="http://www.derm.gld.gov.au/wildlife-ecosystems/wildlife/wildlife-online/">http://www.derm.gld.gov.au/wildlife-ecosystems/wildlife/wildlife online/</a>


Environment Australia (2001). *A Directory of Important Wetlands in Australia, Third Edition*. Environment Australia, Canberra.

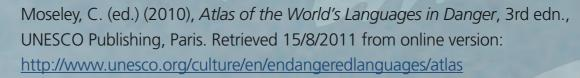
Hill, R., Baird, A., Buchanan, D., Denman, C., Fischer, P., Gibson, K., Johnson, J., Kerry, A., Kulka, G., MAdsen, E., Olbar, A., Olbar, L., Pierce, J., Schuan, J., Shipton, E., Shipton, H., Smith, J., Sykes, R., Walker, E., Walker, W., Wallace, P., Yerry, B., Yougie, D., Ball, D., Barney, E., Buchanan, R., Buchanan, R., Denman, H., Fischer, R., Gibson, R., Talbot, L., Tayley, E., Tayley, N., Walker, D., Walker, K., Wallace, M., and Yougie, L. 2004, *Yalanji-Warranga Kaban. Yalanji People of the Rainforest Fire Management Book*, Little Ramsay Press, Cairns.

Jabalbina Yalanji Aboriginal Corporation (2011, unpublished). *Jalun Kujilka Nganjinanja Dandiku (Keeping Sea Country Strong and Healthy),* Eastern Kuku Yalanji Sea Country Project Activity Report.

Kuku Nyungkal People, Hill, R., Pert, R.L., Shee, R. 2011 (unpublished). *Caring for Kuku Nyungkal Country. Eastern Kuku Yalanji Indigenous Protected Area Management Plan Stage 1*, Jabalbina Yalanji Aboriginal Corporation and CSIRO, Cairns.

Lutheran Church of Australia (Queensland) (1978) Report of Visitation, 11-29 June.





QPWS (unpub.). Proposed Draft Daintree, Ngalba Bulal & Black Mountain National Pks & Bloomfield River Conservation Pk Management Plan.

SEWPAC 2011, Directory of Important Wetlands in Australia, Commonwealth Government, Canberra. Retreived 17/5/2012 from online version: <a href="http://www.environment.gov.au/cgi-bin/wetlands/search.pl?smode=DOIW">http://www.environment.gov.au/cgi-bin/wetlands/search.pl?smode=DOIW</a>



Indigenous Protected Area (IPA)



### 11 Appendices

### Appendix 1 – Reserves to be managed under the Eastern Kuku Yalanji IPA Stage 2 – Jalunji-Warra Land and Sea Country

- Newell Town Reserve (joint trustee with Cairns Regional Council)
- Rocky Point (unnamed reserve, Lot 5 SR159909; joint trustee with Cairns Regional Council)
- North Wonga Beach Protection Reserve (joint trustee with Cairns Regional Council)
- South Arm Cultural and Environmental Reserve
- Daintree River Cultural and Environmental Reserve
- Baileys Creek Cultural and Environmental Reserve
- Kaba Kada (Cow Bay) Beach Protection Reserve

- Blue Hole Cultural and Environmental Reserve (joint trustee with Cairns Regional Council)
- Thornton Beach Beach Protection Reserve
- Noah Head (unnamed reserve, Lots 11 and 13, SR804234; joint trustee with Cairns Regional Council)
- Banabila (Bloomfield River Mouth) Beach Protection Reserve
- Weary Bay Beach Protection Reserve (joint trustee with Cook Shire Council)
- Bauer Inlet Cultural and Environmental Reserve
- North Weary Bay Beach Protection Reserve

### Appendix 2 – Regional Ecosystems on Jalunji-Warra Bubu

RE	Regional Ecosystem Description	Vegetation Management Act Status	Herbarium Biodiversity Status
3.3.2	Semi-deciduous mesophyll/notophyll vine forest. Occurs on alluvia	Least concern	Of concern
7.1.1	Mangrove closed forest to open shrubland of areas subject to regular tidal inundation	Least concern	No concern
7.1.2	Sporobolus virginicus grassland, samphire open to sparse forbland, and bare saltpans, on plains near mangroves	Of concern	Of concern
7.1.3	Schoenoplectus litoralis and/or Eleocharis dulcis sparse sedgeland, or Melaleuca quinquenervia shrubland to open forest, in swamps which fluctuate periodically between freshwater and estaurine	Of concern	Endangered
7.1.4	Mangrove and vine forest communities of the brackish zone	Of concern	Endangered
7.2.1	Mesophyll vine forest on beach ridges and sand plains of beach origin	Endangered	Endangered
7.2.2	Notophyll to microphyll vine forest on beach ridges and sand plains of beach origin	Of concern	Endangered
7.2.3	Corymbia tessellaris and/or Acacia crassicarpa and/or C. intermedia and/or C. clarksoniana closed forest to woodland, of beach ridges, predominantly of Holocene age	Of concern	Of concern
7.2.4	Eucalyptus spp. (often E. pellita or Corymbia intermedia) open forest and/or Lophostemon suaveolens open forest on swampy sand plains of beach origin, and Pleistocene beach ridges	Of concern	Of concern
7.2.7	Casuarina equisetifolia +/- Corymbia tessellaris open forest +/- groved vine forest shrublands on beaches and foredunes	Of concern	Endangered
7.2.8	Melaleuca leucadendra open forest to woodland on sands of beach origin	Of concern	Endangered
7.2.9	Melaleuca quinquenervia shrubland to closed forest, or Lepironia articulata open to closed sedgeland on dune swales and swampy sand plains of beach origin	Of concern	Endangered

RE	Regional Ecosystem Description	Vegetation Management Act Status	Herbarium Biodiversity Status
7.3.3	Mesophyll vine forest with Archontophoenix alexandrae on poorly drained alluvial plains	Of concern	Endangered
7.3.5	Melaleuca quinquenervia and/or Melaleuca cajaputi closed forest to shrubland on poorly drained alluvial plains	Least concern	Endangered
7.3.10	Simple to complex mesophyll to notophyll vine forest on moderate to poorly drained, moderately-fertile alluvial plains	Of concern	Endangered
7.3.12	Mixed eucalypt open forest to woodland, dominated by Eucalyptus tereticornis and Corymbia tessellaris +/- Melaleuca dealbata, (or vine forest with these species as emergents), on alluvial plains of lowlands	Endangered	Endangered
7.3.13	Corymbia nesophila open forest to woodland on alluvium	Of concern	Endangered
7.3.17	Complex mesophyll vine forest on well drained alluvium of high fertility	Endangered	Endangered
7.3.19	Corymbia intermedia or C. tessellaris +/- Eucalyptus tereticornis open forest (or vine forest with these species as emergents), on well drained alluvium	Of concern	Of concern
7.3.20	Corymbia intermedia and Syncarpia glomulifera, or C. intermedia and Eucalyptus pellita, or Syncarpia glomulifera and Allocasuarina spp., or E. cloeziana, or C. torelliana open forests (or vine forests with these species as emergents), on alluvial fans at the base of ranges	Of concern	Of concern
7.3.23	Simple to complex semi-deciduous notophyll to mesophyll vine forest on lowland alluvium	Endangered	Endangered
7.3.25	Melaleuca leucadendra +/- vine forest species, open to closed forest, on alluvium fringing streams	Of concern	Of concern
7.3.28	Rivers and streams including riparian herbfield and shrubland on river and alluvium and rock within stream beds	Of concern	Endangered
7.3.30	Complex of fernlands and sedgelands with emergent rainforest pioneering spp., in permanently wet peat swamps of alluvial plains	Endangered	Endangered
7.3.38	Complex notophyll vine forest with emergent Agathis robusta, on alluvial fans	Of concern	Of concern
7.3.40	Eucalyptus tereticornis medium to tall open forest on well drained alluvial plains of lowlands	Endangered	Endangered
7.3.44	Eucalyptus leptophleba +/- Corymbia clarksoniana open forest to woodland, on alluvium, in near-coastal areas with moderate rainfall	Endangered	Endangered
7.3.45	Corymbia clarksoniana +/- C. tessellaris +/- Eucalyptus drepanophylla open forest to open woodland on alluvial plains	Least concern	Of concern
7.3.46	Lophostemon suaveolens open forest to woodland on alluvial plains	Endangered	Endangered
7.3.49	Notophyll vine forest on rubble terraces of streams	Of concern	Of concern
7.3.6	Melaleuca dealbata +/- Melaleuca leucadendra open forest on poorly drained alluvial plains	Endangered	Endangered
7.3.7	Eucalyptus pellita and Corymbia intermedia open forest to woodland (or vine forest with emergent E. pellita and C. intermedia), on poorly drained alluvial plains	Endangered	Endangered
7.3.8	Melaleuca viridiflora +/- Eucalyptus spp. +/- Lophostemon suaveolens open forest to open woodland on alluvial plains	Least concern	Endangered
7.3.9	Corymbia tessellaris, Acacia spp., Melaleuca spp., open forest on poorly drained alluvial plains	Endangered	Endangered

RE	Regional Ecosystem Description	Vegetation Management Act Status	Herbarium Biodiversity Status
7.11.1	Simple to complex mesophyll to notophyll vine forest on moderately to poorly drained metamorphics (excluding amphibolites) of moderate fertility of the moist and wet lowlands, foothills and uplands at present	Least concern	No concern
7.11.2	Notophyll or mesophyll vine forest with Archontophoenix alexandrae or Licuala ramsayi, on metamorphics	Of concern	Of concern
7.11.3	Semi-deciduous mesophyll vine forest on metamorphics, of the moist and dry foothills and lowlands	Of concern	Of concern
7.11.5	Eucalyptus pellita +/- Corymbia intermedia open forest (or vine forest with E. pellita and C. intermedia emergents), on metamorphics	Least concern	No concern
7.11.7	Complex notophyll vine forest with Agathis robusta emergents, on metamorphics of moist foothills and uplands	Least concern	No concern
7.11.8	Acacia polystachya woodland to closed forest, or Acacia mangium and Acacia celsa open to closed forest, on metamorphics	Of concern	Of concern
7.11.10	Acacia celsa open to closed forest on metamorphics	Of concern	Of concern
7.11.12	Simple notophyll vine forest of moist to very wet metamorphic uplands and highlands	Least concern	No concern
7.11.16	Eucalyptus portuensis and Corymbia intermedia open forest to woodland, on wet and moist metamorphics of foothills and uplands	Of concern	Endangered
7.11.18	Corymbia intermedia and/or C. tessellaris +/- Eucalyptus tereticornis medium to tall open forest to woodland (or vine forest with these species as emergents), on coastal metamorphic headlands and near-coastal foothills	Of concern	Of concern
7.11.19	Corymbia intermedia and/or Lophostemon suaveolens open forest to woodland of uplands, on metamorphics	Of concern	Of concern
7.11.23	Complex mesophyll vine forest on fertile, well drained metamorphics of very wet and wet footslopes	Of concern	Of concern
7.11.24	Closed vineland of wind disturbed vine forest, on metamorphics	Of concern	Of concern
7.11.26	Rock pavements with Allocasuarina littoralis and Syncarpia glomulifera open to closed shrublands or Bombax ceiba and Cochlospermum gillivraei open woodland, or Acacia spp. shrubland, on metamorphics	Of concern	Endangered
7.11.27	Simple microphyll vine-fern forest or microphyll vine-sedge forest of wet metamorphic uplands and highlands	Of concern	Of concern
7.11.28	Wind-sheared notophyll vine forest of exposed metamorphic ridge crests and steep slopes	Of concern	Of concern
7.11.30	Simple notophyll vine forest of Blepharocarya involucrigera on metamorphics	Of concern	Of concern
7.11.32	Syncarpia glomulifera and/or Allocasuarina spp. +/- heathy understorey, medium to tall woodland to open forest (or vine forest with these species as emergents), of steep rocky metamorphic slopes with shallow soils	Of concern	Of concern
7.11.34	Complex of shrublands, low heathy or shrubby woodlands and low forests, with Corymbia tessellaris and C. intermedia or Melaleuca viridiflora, Allocasuarina spp. and Acacia spp. on metamorphic coastal headlands a	Of concern nd islands	Of concern
7.11.39	Themeda triandra, or Imperata cylindrica, Sorghum nitidum and Mnesithea rottboellioides closed tussock grassland, on metamorphic headlands and near-coastal hills	Of concern	Endangered
7.11.40	Complex of sclerophyll communities dominated by Syncarpia glomulifera or Melaleuca spp. or sedges or ferns, or microphyll vine forest with Trochocarpa bellendenkerensis, of very wet highlands, on quartzite or associated metamorphics	Of concern	Of concern
7.11.44	Eucalyptus tereticornis open forest to woodland of coastal metamorphic foothills	Of concern	Of concern

RE	Regional Ecosystem Description	Vegetation Management Act Status	Herbarium Biodiversity Status
7.11.46	Eucalyptus portuensis open forest, often with Corymbia nesophila, on near-coastal metamorphic foothills north of the Daintree River	Of concern	Of concern
7.11.47	Corymbia nesophila open forest of moderate to steep metamorphic slopes	Of concern	Of concern
7.11.49	Eucalyptus leptophleba, Corymbia clarksoniana and E. platyphylla open forest to woodland, on moist metamorphic foothills	Of concern	Of concern
7.12.1	Simple to complex mesophyll to notophyll vine forest on moderately to poorly drained granites and rhyolites of moderate fertility of the moist and wet lowlands, foothills and uplands	Least concern	No concern
7.12.2	Notophyll or mesophyll vine forest with Archontophoenix alexandrae or Licuala ramsayi, on granites and rhyolites	Of concern	Of concern
7.12.5	Eucalyptus pellita +/- Corymbia intermedia open forest, or Acacia mangium and Lophostemon suaveolens open forest (or vine forest with these species as emergents), on granites and rhyolites	Of concern	Endangered
7.12.9	Acacia celsa open to closed forest on granites and rhyolites	Of concern	Of concern
7.12.6	Semi-deciduous mesophyll vine forest on granites and rhyolites, of the moist and dry lowlands and foothills	Of concern	Of concern
7.12.16	Simple to complex notophyll vine forest of cloudy wet and moist uplands and highlands on granites and rhyolites, including small areas of Araucaria bidwilli	Least concern	No concern at present
7.12.19	Simple microphyll vine-fern forest with Balanops austaliana, Elaeocarpus spp., Trochocarpa bellendenkerensis, Uromyrtus spp. +/- Agathis atropurpurea of cloudy wet highlands, on granite and rhyolite	Least concern	No concern
7.12.20	Simple microphyll vine-fern thicket of cloudy wet and moist windswept high exposed peaks on granite	Of concern	Of concern
7.12.28	Eucalyptus platyphylla +/- E. drepanophylla +/- Corymbia spp. open woodland to open forest on granite and rhyolite	Least concern	No concern
7.12.37	Rock pavements and see areas of wet lowlands, uplands and highlands of the eastern escarpment and central range (excluding high granite areas of Hinchinbrook Island and Bishops Peak) on granite and rhyolite, with Allocasuarina spp. shrublands and/or sedgelands	Of concern	Of concern
7.12.39	Complex mesophyll vine forest on fertile, well drained granites and rhyolites of very wet and wet lowlands, foothills and uplands	Of concern	Of concern
7.12.48	Wind-sheared notophyll vine forest of exposed granite and rhyolite ridge-crests and steep slopes	Of concern	Of concern
7.12.54	Complex of shrublands and low open forests on wind-exposed granite and rhyolite coastal headlands and islands, on skeletal soils	Of concern	Of concern
7.12.65	Rock pavements or areas of skeletal soil, on granite and rhyolite, mostly of dry western or southern areas, often with shrublands to closed forests of Acacia spp. and/or Lophostemon suaveolens and/or Allocasuarina littoralis and/or Eucalyptus lockyeri subsp. exuta	Least concern	Of concern
7.12.67	Gleichenia dicarpa, Gahnia sieberiana, Lycopodiella cernua, Lycopodium deuterodensum closed fernland of granite highlands, on Thornton Peak and Mt Bartle Frere	Of concern	Endangered

### Appendix 3 – Threatened Species on Jalunji-Warra Bubu and Jalun

(**Abbreviations**: NCA = Queensland Nature Conservation Act; EPBC = Commonwealth Environment Protection and Biodiversity Conservation Act; E = endangered; V = vulnerable; NT = near threatened; PE = presumed extinct; CE = critically endangered (EPBC))

Family	Eastern Yalanji/ English name	Latin name	Status (Qld NCA unless stated)
Juku/Duday (Plants)			
Club mosses			
Lycopodiaceae	blue tassel fern	Huperzia dalhousiana	E
Lycopodiaceae	rat's tail tassel fern	Huperzia filiformis	E
Lycopodiaceae	rock tassel fern	Huperzia squarrosa	E
Lycopodiaceae	coarse tassel fern	Huperzia phlegmaria	NT
Lycopodiaceae	layered tassel fern	Huperzia phlegmarioides	V
Ferns			
Blechnaceae		Pteridoblechnum acuminatum	NT
Cyatheaceae	(type of malurri); wig tree fern	Cyathea baileyana	NT
Dennstaedtiaceae	fern	Oenotrichia dissecta	NT
Dicksoniaceae	(type of malurri); tree fern	Calochlaena villosa	NT
Dryopteridaceae		Dryopteris sparsa	V
Grammitidaceae	fern growing on trees	Ctenopteris walleri	V
Grammitidaceae		Grammitis reinwardtii	V
Hymenophyllaceae		Hymenophyllum pallidum	NT
Hymenophyllaceae		Crepidomanes bipunctatum	PE
Hymenophyllaceae		Crepidomanes aphlebioides	Е
Hymenophyllaceae		Crepidomanes pallidum	NT
Hymenophyllaceae		Hymenophyllum kerianum	NT
Hymenophyllaceae		Hymenophyllum whitei	PE, EKY bubu only (Wundu)
Lindsaeaceae		Lindsaea terrae-reginae	V
Polypodiaceae	pimple fern	Microsorum membranifolium	NT
Thelypteridaceae		Chingia australis	E
Conifers			
Podocarpaceae	Mt. Spurgeon black pine	Prumnopitys ladei	
Flowering plants – ancier	nt families		
Annonaceae	(lowland rainforest shrub)	Haplostichanthus ramiflorus	NT, EKY Jalunji-Warra bubu only
Annonaceae	(rainforest shrub)	Haplostichanthus submontanus subsp. submontanus	NT, EKY bubu only

Family	Eastern Yalanji/ English name	Latin name	Status (Qld NCA unless stated)
Annonaceae	(rainforest shrub)	Meiogyne hirsute	NT
Annonaceae	(small lowland rainforest tree)	Pseuduvaria froggattii	NT
Lauraceae	(rainforest tree)	Beilschmiedia castrisinensis	NT, EKY bubu only
Lauraceae	Boonjee blush walnut (rainforest tree)	Beilschmiedia volckii	NT
Lauraceae	(small lowland rainforest tree)	Endiandra anthropophagorum	NT
Lauraceae	(lowland rainforest tree)	Endiandra cooperana	E, EKY Jalunji-Warra bubu only
Lauraceae	coach walnut	Endiandra dichrophylla	NT
Lauraceae	(lowland rainforest tree)	Endiandra grayi	V, EKY Jalunji-Warra bubu only
Lauraceae	(upland and mountain rainforest tree)	Endiandra jonesii	V
Lauraceae	Noah's walnut	Endiandra microneura	NT, EKY Jalunji-Warra bubu only
Lauraceae	(mountain rainforest tree)	Endiandra phaeocarpa	V
Lauraceae	bollywood	Litsea granitica	V
Monimiaceae	(small mountain rainforest tree)	Endressia wardellii	NT
Monimiaceae	(rainforest shrub)	Hemmantia webbii	NT, EKY Jalunji-Warra bubu (Mt Hemmant) only)
Monimiaceae	Tetra beech (small mountain rainforest tree)	Steganthera laxiflora subsp. lewisensis	NT
Monimiaceae	(upland rainforest shrub)	Wilkiea sp. (McDowall Range J.G.Tracey 14552)	NT, EKY bubu only
Piperaceae	(rainforest herb)	Peperomia bellendenkerensis	NT
Winteraceae	Australian pepper tree (small mountain rainforest tree)	Bubbia queenslandiana subsp. queenslandiana	NT
Winteraceae	(small mountain rainforest tree)	Bubbia whiteana	V, EKY bubu only
Flowering plants – other	r dicots (seedlings have 2 leaflets)		
Acanthaceae	(vine)	Rhaphidospora cavernarum	NT
Apocynaceae	rusty vine	Marsdenia hemiptera	NT
Araliaceae	(small rainforest tree)	Polyscias bellendenkerensis	V
Araliaceae	geranium-leaved trachymene (mountain herb)	Trachymene geraniifolia	NT
Argophyllaceae	(mountain shrub)	Argophyllum cryptophlebum	NT
Casuarinaceae	Daintree Christmas tree	Gymnostoma australianum	V, EKY bubu only
Celastraceae	(rainforest shrub)	Euonymus globularis	NT
Clusiaceae	(small mountain rainforest tree)	Garcinia brassii	NT
Clusiaceae	(small lowland rainforest tree)	Mesua larnachiana	V, EKY bubu only

Family	Eastern Yalanji/ English name	Latin name	Status (Qld NCA unless stated)
Connaraceae	water vine	Rourea brachyandra	NT
Cunoniaceae	mountain sycamore	Ceratopetalum corymbosum	V, EKY bubu only (Wundu summit)
Cunoniaceae	(rainforest tree)	Ceratopetalum macrophyllum	NT, EKY bubu only
Droseraceae	trailing sundew	Drosera prolifera	V
Ebenaceae	(rainforest shrub)	Diospyros sp. (Bamaga B.P.Hyland 2517)	V
Ebenaceae	mountain ebony	Diospyros sp. (Mt Lewis L.S.Smith 10107)	NT
Ebenaceae	(small mountain rainforest tree)	Diospyros sp. (Mt Spurgeon C.T.White 10677)	NT
Elaeocarpaceae	rusty carabeen	Aceratium ferrugineum	NT
Elaeocarpaceae	(type of janbal), brown quandong	Elaeocarpus coorangooloo	NT
Elaeocarpaceae	(type of janbal)	Elaeocarpus stellaris	NT
Elaeocarpaceae	(type of janbal)	Peripentadenia phelpsii	V
Ericaceae	(shrub)	Dracophyllum sayeri	V
Ericaceae	(heath)	Leucopogon malayanus subsp. novoguineensis	V
Escalloniaceae	(small mountain rainforest tree)	Polyosma rigidiuscula	NT
Euphorbiaceae	(rainforest shrub)	Whyanbeelia terrae-reginae	NT
Fabaceae	northern wisteria (rainforest vine)	Callerya pilipes	NT
Fabaceae	(lowland rainforest vine)	Dioclea hexandra	V
Fabaceae	(lowland rainforest vine)	Strongylodon lucidus	NT
Flacourtiaceae	(small rainforest tree)	Ryparosa kurrangii	NT
Gesneriaceae	(mountain rainforest shrub)	Lenbrassia Australiana	NT
Gesneriaceae	(rainforest shrub)	Lenbrassia australiana var. glabrescens	NT
Gesneriaceae	(rainforest shrub)	Boea kinnearii	E
Hamamelidiceae	Fleckers hard alder	Neostrearia fleckeri	NT
Hamamelidiceae	(small rainforest tree)	Noahdendron nicholasii	E
Lamiaceae	(herb from rocky areas)	Plectranthus spectabilis	NT
Lamiaceae	mintbush	Prostanthera albohirta	PE
Malphigiaceae	shower of gold (lowland rainforest vine)	Tristellateia australasiae	NT
Meliaceae	(small mountain rainforest tree)	Aglaia brassii	NT
Mimosaceae	(type of raintree)	Albizia sp. (Windsor Tableland B.Gray 2181)	V
Mimosaceae	(lowland rainforest shrub/small tree)	Archidendron kanisii	E, EKY Jalunji-Warra bubu only
Mimosaceae	yellow siris (rainforest tree)	Archidendropsis xanthoxylon	NT
Menispermaceae	(upland and mountain rainforest vine)	Hypserpa smilacifolia	NT

Family	Eastern Yalanji/ English name	Latin name	Status (Qld NCA unless stated)
Myrtaceae	(small rainforest tree)	Gossia lewisensis	NT
Myrtaceae	(small rainforest tree)	Gossia lucida	NT
Myrtaceae	(small rainforest tree)	Gossia macilwraithensis	NT
Myrtaceae	(lowland rainforest shrub)	Rhodomyrtus effusa	NT
Myrtaceae	(lowland rainforest lilly pilly tree)	Syzygium glenum	NT
Myrtaceae	(type of jina jina; rainforest tree)	Waterhousea mulgraveana	NT
Myrtaceae	(penda growing in lowland creeks)	Xanthostemon formosus	E, EKY Jalunji-Warra bubu only
Myrtaceae	fragrant boxwood	Xanthophyllum fragrans	NT
Myrtaceae	(type of penda tree growing on granite)	Xanthostemon graniticus	NT
Myrtaceae	Bloomfield penda	Xanthostemon verticellatus	E, EKY bubu only
Phyllanthaceae	(small rainforest tree)	Cleistanthus discolor	NT
Phyllanthaceae	(small lowland rainforest tree)	Cleistanthus myrianthus	NT
Phyllanthaceae	(rainforest shrub)	Phyllanthus brassii	V
Phyllanthaceae	(small rainforest tree)	Glochidion pruinosum	NT
Phyllanthaceae	(small rainforest tree)	Glochidion pungens	NT
Picrodendraceae	shiny southern box	Austrobuxus megacarpus	NT
Picrodendraceae	(rainforest tree)	Dissiliaria tuckeri	V
Proteaceae	Muellers silky oak	Austromuellera trinervia	NT
Proteaceae	(mountain rainforest tree)	Austromuellera valida	V
Proteaceae	spotted oak	Buckinghamia ferruginiflora	NT, EKY bubu only
Proteaceae	Grays silky oak	Helicia grayi	NT
Proteaceae	(small mountain rainforest tree)	Helicia lewisensis	V
Proteaceae	(small rainforest tree)	Megahertzia amplexicaulis	NT, EKY bubu only
Proteaceae	giant-leaved stenocarpus	Stenocarpus cryptocarpus	NT
Proteaceae	fern-leaved stenocarpus (upland and mountain rainforest tree)	Stenocarpus davallioides	NT
Rubiaceae	(mountain rainforest shrub)	Cyclophyllum costatum	V
Rubiaceae	(lowland rainforest shrub)	Gardenia actinocarpa	E, EKY Jalunji-Warra bubu only
Rubiaceae	(herb)	Hedyotis novoguineensis	E
Rubiaceae	Ant plant	Myrmecodia beccarii	V
Rubiaceae	Daintree gardenia	Randia audasii	NT
Rubiaceae	(rainforest shrub)	Wendlandia basistaminea	NT
Rubiaceae	(small mountain rainforest tree)	Wendlandia connate	NT

Family	Eastern Yalanji/ English name	Latin name	Status (Qld NCA unless stated)
Rutaceae	(small rainforest tree)	Acronychia acuminata	NT, EKY bubu only
Rutaceae	Queensland wild lime	Citrus inodora	V
Rutaceae	(small lowland rainforest tree)	Euodia hylandii	NT
Rutaceae	(lowland rainforest shrub)	Euodia pubifolia	V
Rutaceae	mountain silkwood	Flindersia oppositifolia	NT
Rutaceae	(rainforest shrub)	Leionema ellipticum	V
Rutaceae	(small mountain rainforest tree)	Medicosma glandulosa	NT
Sapindaceae	(rainforest shrub)	Diploglottis harpullioides	NT
Sapindaceae	Daintree foambark	Jagera madida	NT
Sapindaceae	Noah's tamarind	Lepiderema hirsuta	NT, EKY bubu only
Sapindaceae	(upland and mountain rainforest shrub)	Sarcopteryx acuminata	V
Sapindaceae	(mountain rainforest shrub)	Sarcopteryx montana	NT
Sapindaceae	(small rainforest tree)	Sarcotoechia villosa	NT
Sapindaceae	(small rainforest tree)	Toechima pterotocarpa	E
Solanaceae	(type of nightshade in mountain rainforest)	Solanum dimorphispinum	NT
Sapindaceae	(small rainforest tree)	Lepiderema hirsute	NT
Sapindaceae	(small rainforest tree)	Mischocarpus albescens	NT
Sapindaceae	(small rainforest tree)	Sarcopteryx acuminata	NT
Symplocaceae	(small rainforest tree)	Symplocos ampulliformis	NT
Symplocaceae	(mountain rainforest shrub)	Symplocos graniticola	V
Symplocaceae	Mt Finnigan hazelwood	Symplocos oresbia	NT
Symplocaceae	(small mountain rainforest tree)	Symplocos stawellii var. montana	NT
Thymelaeaceae	(small mountain rainforest tree)	Phaleria biflora	V
Flowering plants – mono	ocots (seedlings have 1 leaflet - grasses, p	alms, sedges etc)	
Araceae	(rainforest vine)	Pothos brassii	NT
Arecaceae	(type of walking stick palm)	Linospadix microcaryus	NT
Arecaceae	(type of walking stick palm)	Linospadix palmerianus	NT
Arecaceae	Arenga palm	Arenga australasica	V
Cyperaceae	(sedge)	Carex breviscapa	NT
Cyperaceae	(sedge)	Carex rafflesiana	NT
Cyperaceae	(sedge)	Paramapania parvibractea	NT
Laxmanniaceae	(sedge)	Romnalda ophiopogonoides	V, EKY bubu only

Family	Eastern Yalanji/ English name	Latin name	Status (Qld NCA unless stated)
Orchidaceae	(tree or rock orchid)	Adelopetalum boonjee	NT
Orchidaceae	pauper orchid	Aphyllorchis anomala	NT
Orchidaceae	(lowland rainforest ground orchid)	Demorchis queenslandica	NT
Orchidaceae	Cooktown orchid	Dendrobium bigibbum	V
Orchidaceae	brown antelope orchid	Dendrobium johannis	V
Orchidaceae	mangrove orchid	Dendrobium mirbelianum	E
Orchidaceae	blue orchid	Dendrobium nindii	E
Orchidaceae	(tree orchid)	Eria irukandjiana	NT
Orchidaceae	green jewel orchid	Eucosia umbrosa	NT
Orchidaceae	(tree or rock orchid)	Oxysepala grandimesense	NT, EKY bubu only
Pandanaceae	climbing pandan (lowland rainforest)	Freycinetia marginata	V
Pandanaceae	climbing pandan (lowland rainforest)	Freycinetia percostata	V
Poaceae	(grass)	Ichnanthus pallens var. major	NT
Poaceae	(grass)	Isachne sp. (Cape Tribulation R.L.Jago 4560)	EKY Jalunji-Warra bubu only (Palm Rd)
Poaceae	Hairy-joint grass	Arthraxon hispidus	V
Poaceae	(grass from lowland rainforest creeks and rocks)	Garnotia stricta var. longiseta	NT
Poaceae	Creek grass	Centotheca philippinensis	NT
Poaceae	(grass)	Neololeba atra	NT
Zingiberaceae	Slender ginger	Alpinia hylandii	NT
Minya (Animals)			
Mammals			
Vespertilionidae	(type of <i>mali</i> ) golden-tipped bat	Kerivoula papuensis	NT
Vespertilionidae	(type of <i>mali</i> )	Hipposideros diadema reginae	NT
Hipposideridae	(type of <i>mali</i> ) Semon's leaf-nosed bat	Hipposideros semoni	E
Vespertilionidae	(type of mali) tube-nosed insectivorous bat	Murina florium	V
Rhinolophidae	(type of <i>mali</i> ) greater large-eared horseshoe bat	Rhinolophus philippinensis	E
Pteropidae	kambi, spectacled flying-fox	Pteropus conspicillatus	C (V under EPBC)
Dasyuridae	(type of <i>waykal</i> or <i>jungarr</i> ) spotted-tailed quoll (northern subspecies)	Dasyurus maculatus gracilis	E
Macropodidae	jarrabina, Bennett's tree-kangaroo	Dendrolagus bennettianus	NT

Family	Eastern Yalanji/ English name	Latin name	Status (Qld NCA unless stated)
Petauridae	(type of <i>bala</i> ), yellow-bellied glider (northern subspecies)	Petaurus australis unnamed subsp.	V
Pseudocheiridae	(type of yawa), Green ringtail possum	Pseudochirops archeri	NT
Balaenopteridae	yalmburrajaka (humpback whale)	Megaptera novaeangliae	V (EPBC)
Delphinidae	Type of <i>biwuy</i> (Australian snubfin dolphin)	Orcaella heinsohni	(Being considered for Vulnerable status under EPBC)
Dugongidae	kirrbaji (dugong)	Dugong dugon	V (IUCN)
Dikal (Birds)			
Estrildidae	blue-faced parrot-finch	Erythrura trichroa	NT
Psittacidae	yinjul, Macleay's fig-parrot	Cyclopsitta diophthalma macleayana	V
Accipitridae	jinabiju, grey goshawk	Accipiter novaehollandiae	NT
Accipitridae	jinabiju, red goshawk	Erythrotriorchis radiatus	Е
Apodidae	jangkan, Australian swiftlet	Aerodramus terraereginae	NT
Strigidae	(type of <i>ngurrku</i> or <i>bulnja</i> ), rufous owl (southern subspecies)	Ninox rufa queenslandica	V
Haematopodidae	sooty oystercatcher	Haematopus fuliginosus	NT
Burhinidae	beach stone curlew	Esacus magnirostris	V
Scolopacidae	eastern curlew	Numenius madagascariensis	NT
Casuariidae	kurranji, southern cassowary (southern population)	Casuarius casuarius johnsonii (southern population)	E
Reptiles			
Cheloniidae	ngawiya (green turtle)	Chelonia mydas	V
Cheloniidae	ngawiya (Pacific ridley turtle)	Lepidochelys olivacea	Е
Cheloniidae	ngawiya (flatback turtle)	Natator depressus	V
Cheloniidae	ngawiya (hawksbill turtle)	Eretmochelys imbricata	V
Cheloniidae	ngawiya (loggerhead turtle)	Caretta caretta	Е
Cheloniidae	ngawiya (leatherback turtle)	Dermochelys coriacea	Е
Gekkonidae	Kalkajaka bilbil-bilbil or Kalkajaka kulnba kulnba, Black Mountain gecko	Nactus galgajuga	V
Scincidae	Black Mountain skink	Liburnascincus scirtetis	V
Scincidae	Yellow-blotched forest skink	Eulamprus tigrinus	NT
Scincidae	Burrowing skink	Coeranoscincus frontalis	NT
Scincidae	Grey-bellied sunskink	Lampropholis robertsi	NT
Scincidae	Thornton Peak skink	Calyptotis thorntonensis	NT

E 1	F ( )/  "/F   "		CLI (OLINICA I LI I)
Family	Eastern Yalanji/ English name	Latin name	Status (Qld NCA unless stated)
Crocodylidae	bilngkumu (estuarine crocodile)	Crocodylus porosus	V
Microhylidae	type of yirku-yirku (tapping nurseryfrog)	Cophixalus aenigma	NT
Microhylidae	type of <i>yirku-yirku</i> (beautiful nurseryfrog)	Cophixalus concinnus	V
Microhylidae	type of yirku-yirku (nurseryfrog)	Cophixalus concinnus sensu lato	NT
Microhylidae	type of yirku-yirku (dainty nurseryfrog)	Cophixalus exiguus	V
Microhylidae	type of yirku-yirku (mountain nurseryfrog)	Cophixalus monticola	V
Microhylidae	type of <i>yirku-yirku</i> (Black Mountain boulderfrog)	Cophixalus saxatilis	V
Hylidae	type of <i>yirku-yirku</i> (armoured mistfrog)	Litoria lorica	E
Hylidae	type of yirku-yirku (waterfall frog)	Litoria nannotis	E
Hylidae	type of yirku-yirku (mountain mistfrog)	Litoria nyakalensis	E
Hylidae	type of yirku-yirku (common mistfrog)	Litoria rheocola	E
Hylidae	type of yirku-yirku (tapping green eyed frog	g)	Litoria serrata NT
Hylidae	type of yirku-yirku (Australian lacelid)	Nyctimystes dayi	E
Myobatrachidae	type of yirku-yirku (sharp snouted dayfrog)	Taudactylus acutirostris	E (extinct?)
Myobatrachidae	type of yirku-yirku (northern tinkerfrog)	Taudactylus rheophilus	E
Kuyu (Fish)			
Pristidae	yubuji (dwarf sawfish)	Pristis clavata	V (EPBC)
Pristidae	yubuji (green sawfish)	Pristis zijsron	V (EPBC)
Rhincodontidae	whale shark	Rhincodon typus	V (EPBC)
Gobiidae	opal cling goby	Stiphodon semoni	CE (EPBC)

### Appendix 4 – Pests and Weeds on Jalunji-Warra *Bubu* and *Jalun*

Family	English name	Scientific name	Class of Queensland Declared Pests
Pest animals			
Bufonidae	cane toad	Rhinella marina	
Columbidae	spotted dove	Streptopelia chinensis	
Estrildidae	nutmeg mannikin	Lonchura punctulata	
Sturnidae	common myna	Sturnus tristis	
Suidae	pig	Sus scrofa	2
Gekkonidae	house gecko	Hemidactylus frenatus	

Family	English name	Scientific name	Class of Queensland Declared Pests
Pest plants			
Acanthaceae		Brillantaisia lamium	
Acanthaceae		Hemigraphis alternata	
Acanthaceae	red ivy	Hemigraphis colorata	
Acanthaceae		Justicia betonica	
Acanthaceae		Sanchezia parvibracteata	
Acanthaceae	black-eyed Susan	Thunbergia alata	
Amaranthaceae	alligator weed	Alternanthera philoxeroides	1
Amaranthaceae		Alternanthera brasiliana	
Apocynaceae		Allamanda cathartica	
Apocynaceae	rubber vine	Cryptostegia grandiflora	2
Aristolochiaceae	Dutchmans pipe	Aristolochia spp.	2
Asclepiadaceae	red-head cottonbush	Asclepias curassavica	
Asclepiadaceae	calotrope	Calotropis procura	
Asparagaceae		Sanseviera trifasciata	
Asteraceae	mother-in-laws-tongue	Centratherum punctatum subsp. punctatum	
Asteraceae		Erechtites valerianifolius forma valerianifolius	
Asteraceae		Conyza bonariensis	
Asteraceae	parthenium weed	Parthenium hysterophorus	2
Asteraceae		Ageratum conyzoides subsp. conyzoides	
Asteraceae		Conyza canadensis	
Asteraceae	tall fleabane	Conyza sumatrensis	
Asteraceae		Elephantopus scaber	
Asteraceae	ogiera	Eleutheranthera ruderalis	
Asteraceae		Emilia sonchifolia var. sonchifolia	
Asteraceae	thickhead	Crassocephalum crepidioides	
Asteraceae		Pseudelephantopus spicatus	
Asteraceae	Singapore daisy	Sphagneticola trilobata	2
Asteraceae	Cinderella weed	Synedrella nodiflora	
Begoniaceae		Begonia cucullata	
Bignoniaceae	African tulip tree	Spathodia campanulata	2
Caesalpiniaceae	bauhinia	Bauhinia monandra	

Family	English name	Scientific name Class of Queensland Declared P	ests
Caesalpiniaceae	Indian laburnum	Cassia fistula	
Caesalpiniaceae	candlebush	Senna alata	
Caesalpiniaceae		Senna occidentalis	
Caesalpiniaceae	coffee senna	Senna obtusifolia	
Caesalpiniaceae		Senna tora 2	
Caryophyllaceae		Drymaria cordata subsp. cordata	
Combretaceae		Quisqualis indica	
Convolvulaceae		Argyreia nervosa	
Convolvulaceae		Ipomoea hederifolia	
Convolvulaceae	common morning glory	Ipomoea purpurea	
Convolvulaceae		Merremia dissecta	
Convolvulaceae	turbina	Turbina corymbosa	
Crassulaceae	mother-of-millions	Bryophyllum spp. 2	
Euphorbiaceae	hairy croton	Croton hirtus	
Euphorbiaceae	milkweed	Euphorbia heterophylla	
Euphorbiaceae	castor oil plant	Ricinus communis	
Fabaceae	showy rattlepod	Crotalaria spectabilis	
Fabaceae	Florida beggar-weed	Desmodium tortuosum	
Fabaceae		Vigna unguiculata subsp. dekindtiana	
Fabaceae		Aeschynomene villosa	
Fabaceae		Crotalaria pallida var. obovata	
Fabaceae	gambia pea	Crotalaria goreensis	
Fabaceae	horsegram	Macrotyloma axillare	
Fabaceae		Stylosanthes guianensis	
Fabaceae		Stylosanthes hamata	
Fabaceae		Stylosanthes scabra	
Fabaceae		Tephrosia elegans	
Flacourtiaceae		Flacourtia jangomas	
Lamiaceae		Salvia misella	
Lamiaceae		Hyptis capitata	
Lamiaceae		Hyptis pectinata	
Lamiaceae	hyptis	Hyptis suaveolens	

Family	English name	Scientific name	Class of Queensland Declared Pests
Malvaceae	pink hibiscus	Hibiscus rosasinensis	
Malvaceae	roadside leafbract	Malachra fasciata	
Malvaceae		Sida rhombifolia	
Malvaceae	urena weed	Urena lobata	
Melastomataceae		Dissotis rotundifolia	
Melastomataceae		Tristemma mauritianum var. mauritianum	
Melastomataceae	miconia	Miconia calvescens	1
Melastomataceae		Miconia nervosa	1
Melastomataceae		Dissotis rotundifolia	
Mimosaceae	leucaena	Leucaena leucocephala	
Mimosaceae	sensitive weed	Mimosa pudica	
Mimosaceae	sensitive weed	Mimosa pudica var. unijuga	
Mimosaceae		Samanea saman	
Moraceae		Artocarpus heterophyllus	
Myrsinaceae		Ardisia crenata	
Myrsinaceae		Ardisia eliptica	
Myrtaceae	Brazilian cherry tree	Eugenia uniflora	
Onagraceae		Ludwigia hyssopifolia	
Oxalidaceae		Oxalis corniculata	
Passifloraceae		Passiflora foetida	
Passifloraceae		Passiflora coccinea	
Rosaceae	giant bramble	Rubus alceifolius	
Rubiaceae		Coffea liberica	
Rubiaceae		Mitracarpus hirtus	
Rubiaceae		Spermacoce prostrata	
Solanaceae	birds eye chilli	Capsicum annuum var. glabriusculum	
Solanaceae	thornapples	Datura spp.	
Solanaceae	tobacco bush	Solanum mauritianum	
Solanaceae		Solanum seaforthianum	
Solanaceae		Solanum torvum	
Sparrmanniaceae	chinese burr	Triumfetta rhomboidea	

Family	English name	Scientific name	Class of Queensland Declared Pests
Sparrmanniaceae		Triumfetta pilosa	
Urticaceae	military fern	Pilea microphylla	
Verbenaceae	lantana	Lantana camara	2
Verbenaceae	snakeweed	Stachytarpheta cayennensis	
Verbenaceae	Jamaica snakeweed	Stachytarpheta jamaicensis	
Annonaceae	pond apple	Annona glabra	2
Lauraceae	avocado	Persea americana	
Araceae		Syngonium podophyllum	
Costaceae		Costus dubius	
Cyperaceae	Navua sedge	Cyperus aromaticus	
Cyperaceae	Mullumbimby couch	Cyperus brevifolius	
Cyperaceae		Cyperus sphacelatus	
Dracaenaceae	money plant	Dracaena fragrans	
Marantaceae		Ctenanthe oppenheimiana	
Poaceae	carpet grass	Axonopus compressus	
Poaceae	carpet grass	Axonopus fissifolius	
Poaceae		Bambusa vulgaris	
Poaceae		Bambusa vulgaris	
Poaceae	Guinea grass	Megathyrsus maximus	
Poaceae	red Natal grass	Melinis repens	
Poaceae	molasses grass	Melinis minutiflora	
Poaceae	awnless barnyard grass	Echinochloa colona	
Poaceae	purpletop chloris	Chloris inflata	
Poaceae		Rottboellia cochinchinensis	
Poaceae	Russell River grass	Paspalum paniculatum	
Poaceae	itch grass	Rottboellia cochinchinensis	
Poaceae	blady grass	Imperata cylindrica	
Poaceae	Para grass	Urochloa mutica	
Poaceae	Mossman River Grass	Cenchrus enchinatus	
Poaceae	gamba grass	Andropogon gayanus	2
Poaceae	elephant grass	Pennisetum purpureum	
Poaceae	running bamboo	Phyllostachys spp.	

